

# ශ්‍රී ලංකා ප්‍රජාතාන්ත්‍රික සමාජවාදී ජනරජයේ ගැසට් පත්‍රය

අති විශේෂ

## The Gazette of the Democratic Socialist Republic of Sri Lanka

EXTRAORDINARY

අංක 1869/10 - 2014 ජූලි මස 01 වැනි අඟහරුවාදා - 2014.07.01

No. 1869/10 - TUESDAY JULY 01, 2014

(Published by Authority)

### PART I : SECTION (I) — GENERAL

#### Government Notifications

THE NATIONAL THOROUGHFARES ACT, No. 40 OF 2008

#### Order under Section 8

BY virtue of the powers vested in me by Section 8(1) of the National Thoroughfares Act, No. 40 of 2008 read with Article 44(2) of the Constitution, I, Mahinda Rajapaksa, President, do by this Order declare the roads specified in the Schedule to this Order, to be National Highways.

MAHINDA RAJAPAKSA,  
President.

Colombo,  
24th June 2014.

#### SCHEDULE

Name of Road	Section (km.)	
	From	To
<b>North Western Province :</b>		
1. Padeniya - Anuradhapura Road* Requirement under section 10 ( <i>Annex 1</i> )	0.00	54.32
<b>North Central Province :</b>		
1. Padeniya - Anuradhapura Road** Requirement under section 10 ( <i>Annex 2</i> )	54.32	80.52
2. Sri Maha Bodhi Access Road** Requirement under section 10 ( <i>Annex 3</i> )	0.00	3.10

\* *Gazetting* of this road shall supersede the clause mentioned as “Anuradhapura - Padeniya Road from 29.36 km to 84.47 km” under North Western Province, in the Schedule of National Highways declared by the previous *Gazette Extraordinary*, No. 561/5 dated 06.06.1989. The name of same National Highway shall be amended as “Padeniya - Anuradhapura Road” and new section length of that road shall be from 0.00 km to 54.32 km.

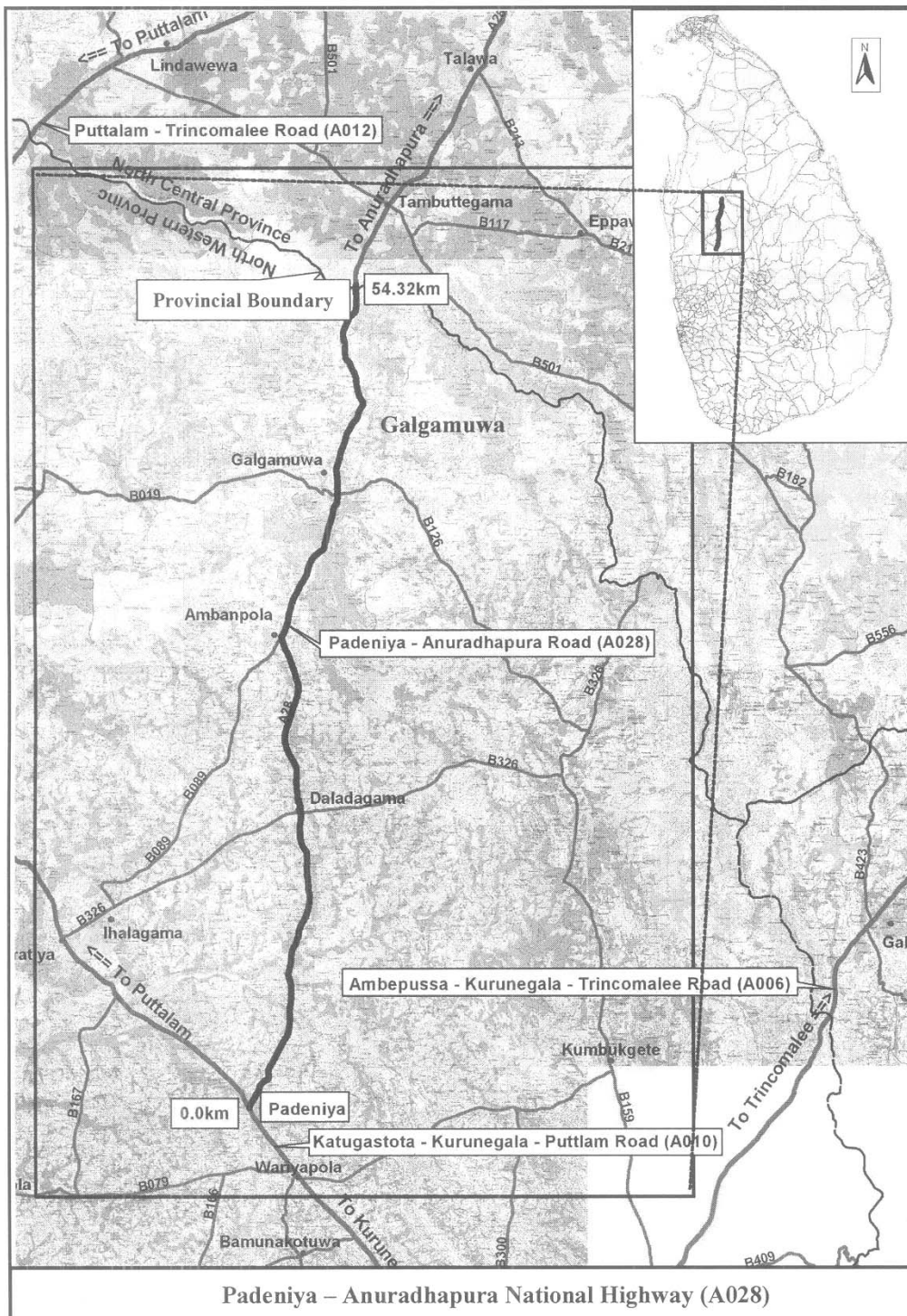
\*\* *Gazetting* of this road shall supersede the clause mentioned as “Anuradhapura - Padeniya Road from 0.00 km to 29.36 km” under North Central Province, in the Schedule of National Highways declared by the previous *Gazette Extraordinary*, No. 561/5 dated 06.06.1989. The same National Highway shall be splitted into two National Highways as follows :

- (1) Padeniya - Anuradhapura Road from 54.32 km to 80.52 km
- (2) Sri Maha Bodi Access Road from 0.00 km to 03.10 km



**Plan specifying the land area of Padeniya – Anuradhapura National Highway**

- (A) (i) (1) Province : North Western  
(2) District : Kurunegala



(ii) Junctions along the National Highway:

Serial No.	Name of the Junction	Chainage At km	Roads connected at the Junction &Type			
			Left		Right	
			Type	Connecting to	Type	Connecting to
1	Padeniya	0 + 000	NH	Puttlam	NH	Kurunegala
2	Minuwangetea, School junction	6 + 340	-	-	PC	Malagane
3	Ella	9 + 490	-	-	PC	Kadambawa
4	Rekogama	16 + 330	-	-	PC	Weehenegama
5	Daladagama	19 + 400	NH	Danikithawa	NH	Moragollagama
6	Ahetuwewa (Ambanpola Town)	30 + 400	-	-	PC	Ahetuwewa
7	Danikithawa (Ambanpola Town)	30 + 850	NH	Danikithawa	-	-
8	Nanneriya (Galgamuwa Town)	39 + 840	NH	Anamaduwa	-	-
9	Nikawewa (Galgamuwa Town)	40 + 530	-	-	NH	Nikawewa
10	Amunukole	45 + 500	-	-	PC	Siyabalangamuwa
11	Mahagalkadawala	47 + 700	PC	Solewewa	-	-
12	NWP/NCP Provincial Boundary	54 + 320				

Type: - NH = National Highway, PC = Provincial Council Road

(iii) Road Components of the National Highway:

A) Culverts:

Type of Culverts	No.
Hume Pipes	68
Box	60

B) Bridges :

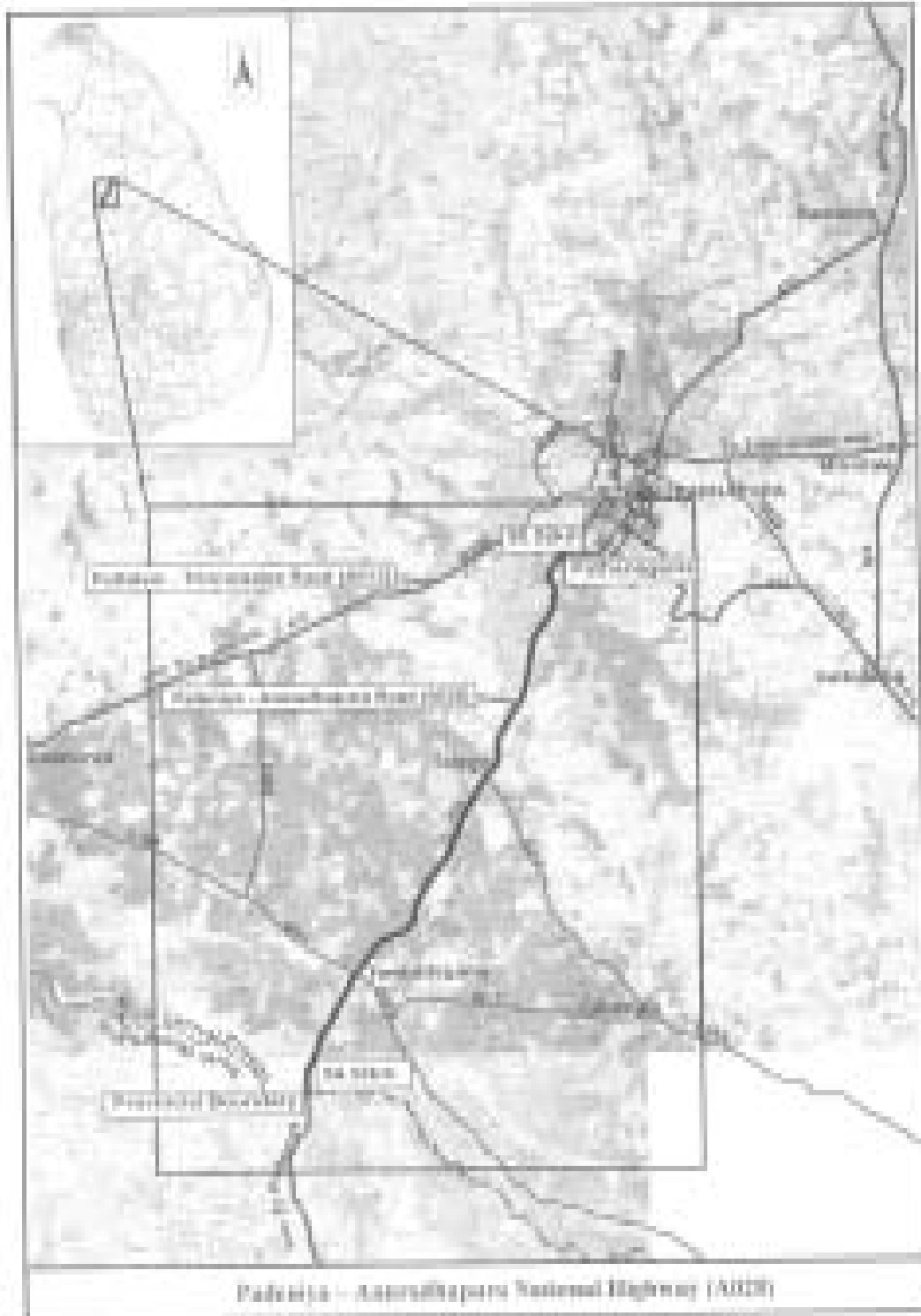
<i>Serial No.</i>	<i>Bridge No.</i>	<i>Name of the Bridge</i>	<i>River / Stream Name</i>	<i>Length of Bridge (m)</i>	<i>Type</i>	<i>Carriageway Width (m)</i>
1	1/1			9.350	Concrete	10.00
2	1/2			9.050	Concrete	10.00
3	1/3			7.400	Concrete	10.00
4	6/3			7.050	Concrete	10.00
5	7/1			7.050	Concrete	10.00
6	10/1	Daduru Oya	Daduru Oya	94.590	Concrete	6.78
7	10/3			9.350	Concrete	10.00
8	11/2	Thalagalla		26.875	Concrete	15.20
9	14/1			7.266	Concrete	10.00
10	14/3			4.700	Concrete	10.00
11	17/2			7.050	Concrete	10.00
12	27/1			9.350	Concrete	10.00
13	27/2			4.700	Concrete	10.00
14	37/2	Mee Oya	Mee Oya	62.107	Concrete	15.20
15	38/1			15.000	Concrete	15.20
16	39/3			4.700	Concrete	10.00
17	40/1			7.050	Concrete	10.00
18	48/2			9.050	Concrete	10.00
19	48/3			9.050	Concrete	10.00
20	50/2			9.050	Concrete	10.00
21	53/1			9.350	Concrete	10.00
22	54/1	Siyambalangamuwa		47.074	Concrete	15.20
23	55/1	Kala Oya	Kala Oya	157.050	Concrete	7.30

(iv) Length & breadth of Right of Way: 54.32 km and 19.0 meters respectively.

(B) The Name by which the National Highway is identified: Padeniya – Anuradhapura National Highway

**Plan specifying the land area of Padeniya – Anuradhapura National Highway**

- (A) (i) (1) Province : North Central  
(2) District : Anuradhapura



(ii) Junctions along the National Highway :

Serial No.	Name of the Junction	Chainage At km	Roads connected at the Junction &Type			
			Left		Right	
			Type	Connecting to	Type	Connecting to
1	NWP/NCP Provincial Boundary	54 + 320		-	-	-
2	Rajanganaya (Thambutthegama Town)	58 + 490	PC	Rajanganaya	-	-
3	Rejina Junction	59 + 790	NH	Andarawewa	NH	Balaluwewa
4	Thalawa	70 + 120	PC	Andarawewa	NH	Kekirawa
5	Srawasthripura	77 + 505	-	-	PC	Nachchaduwa
6	Pothanegama	80 + 520	NH	Puttlam	NH	Trincomalee

Type: - NH = National Highway, PC = Provincial Council Road

(iii) Road Components of the National Highway:

A) Culverts:

Type of Culverts	No.
Hume Pipes	71
Box	18

B) Bridges:

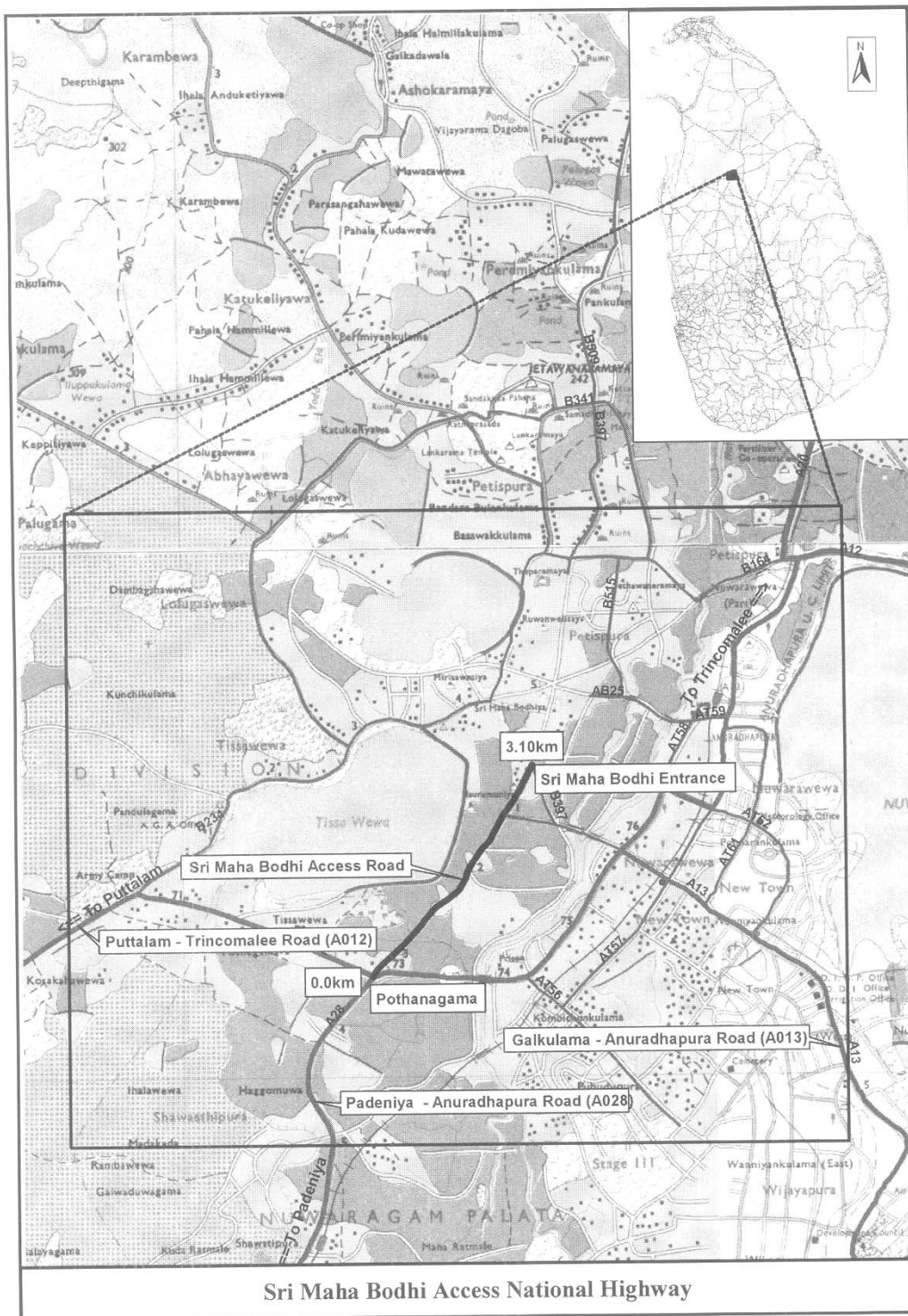
Serial No.	Bridge No.	Name of the Bridge	River / Stream Name	Length of Bridge (m)	Type	Carriageway Width (m)
1	59/2	-	-	7.05	Concrete	10.0
2	59/3	-	Bulugaha Idama Ela	4.70	Concrete	10.0
3	64/4	-	-	10.40	Concrete	10.0
4	67/1	-	-	4.70	Concrete	10.0
5	71/2	-	-	4.70	Concrete	10.0
6	71/3	-	-	4.70	Concrete	10.0
7	77/4	-	-	12.72	Concrete	10.0
8	80/3	-	-	4.70	Concrete	10.0

(iv) Length & breadth of Right of Way: 26.20 km and 19.0 meters respectively.

(B) The Name by which the National Highway is identified: Padeniya – Anuradhapura National Highway

**Plan specifying the land area of Sri Maha Bodhi Access National Highway**

- (A) (i) (1) Province : North Central  
(2) District : Anuradhapura



(ii) Junctions along the National Highway :

Serial No.	Name of the Junction	Chainage At km	Roads connected at the Junction & Type			
			Left		Right	
			Type	Connecting to	Type	Connecting to
1	Pothanegama	0+000	NH	Puttalam	NH	Trincomalee
2	Isurumuniya road junction	1+950	TR	Isurumuniya	TR	Sacred City
3	Kurunegala Junction	2+470	NH	Nochchiyagama	NH	Sacred City
4		3+020	TR	Nochchiyagama road		
5	Sri Maha Bodhi entrance	3+100				

Type: - NH = National Highway, TR = Town Road

(iii) Road Components of the National Highway:

A) Culverts :

Type of Culverts	No.
Hume Pipes	09
Box	06

(iv) Length & breadth of Right of Way: 3.10 km and 16.0 meters respectively.

(B) The Name by which the National Highway is identified: Sri Maha Bodhi Access National Highway

07-448