

ශ්‍රී ලංකා ප්‍රජාතාන්ත්‍රික සමාජවාදී ජනරජයේ ගැසට් පත්‍රය

අති විශේෂ

The Gazette of the Democratic Socialist Republic of Sri Lanka EXTRAORDINARY

අංක 1883/14 - 2014 ඔක්තෝබර් මස 10 වැනි සිකුරාදා - 2014.10.10
No. 1883/14 - FRIDAY, OCTOBER 10, 2014

(Published by Authority)

PART I : SECTION (I) — GENERAL

Government Notifications

CEYLON ELECTRICITY BOARD ACT, No. 17 OF 1969

Order under Section 57

BY VIRTUE of the powers vested in me by Section 57 of the Ceylon Electricity Board Act, No. 17 of 1969, I, Pavithra Wanniarachchi, Minister of Power and Energy, do by this order, approve the proposed acquisition of lands required by the Ceylon Electricity Board and described in the schedule hereto.

PAVITHRA WANNIARACHCHI,
Minister of Power and Energy.

29th September, 2014.

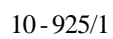
SCHEDULE

Land depicted in the tracing No. CEB/MOGL/LA/02 dated 18.04.2013 prepared by Ceylon Electricity Board in total extent of 4.047 hectares, situated in No. 1071 of Ulapone North G.N division in the Divisional Secretary division of Ganga Ihala Korale, in the Kandy District, in the Central Province, in the Island of Sri Lanka and bounded as follows.

- | | | |
|---------------|---|--|
| 1. Lot No. 47 | — | Land extent 4.047 hectares |
| North | : | Stream ; |
| East | : | Mahaweli river ; |
| West | : | Contour line of 600m MSL and boundary of Ulapone industrial zone ; |
| South | : | Mahaweli river. |
| Claimed by | : | Anura Bandara Kirimatiyawa. |



I කොටස : (I) ඡේදය - ශ්‍රී ලංකා ප්‍රජාතාන්ත්‍රික සමාජවාදී ජනරජයේ අති විශේෂ ගැසට් පත්‍රය - 2014.10.10
PART I : SEC. (I) - GAZETTE EXTRAORDINARY OF THE DEMOCRATIC SOCIALIST REPUBLIC OF SRI LANKA - 10.10.2014



CEYLON ELECTRICITY BOARD ACT, No. 17 OF 1969

Order under Section 57

BY VIRTUE of the powers vested in me by Section 57 of the Ceylon Electricity Board Act, No. 17 of 1969, I, Pavithra Wanniarachchi, Minister of Power and Energy, do by this order, approve the proposed acquisition of lands required by the Ceylon Electricity Board and described in the schedule hereto.

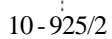
PAVITHRA WANNIARACHCHI,
Minister of Power and Energy.

29th September, 2014.

SCHEDULE

Land depicted in the tracing No. CEB/MOGL/LA/03 dated 18.04.2013 prepared by Ceylon Electricity Board in total extent of 1.366 hectares, situated in No. 1077 of Gampolawela G.N division in the Divisional Secretary division of Uda Palatha, in the Kandy District, in the Central Province, in the Island of Sri Lanka and bounded as follows.

1. Lot No. 14 – Land extent 0.961 hectares
North : Dunhida Ela ;
East : Mahaweli river ;
West : Parallel Line, 60m away from the Mahaweli river ;
South : Stream.
Claimed by : N. Samarasinghe.
2. Lot No. 3 – Land extent 0.405 hectares
North : Stream ;
East : Mahaweli river ;
West : Dunhida Ela ;
South : Land of A. R. Senevirathne.
Claimed by : Thilak Abesinghe.



CEYLON ELECTRICITY BOARD ACT, No. 17 OF 1969

Order under Section 57

BY VIRTUE of the powers vested in me by Section 57 of the Ceylon Electricity Board Act, No. 17 of 1969, I, Pavithra Wanniarachchi, Minister of Power and Energy, do by this order, approve the proposed acquisition of lands required by the Ceylon Electricity Board and described in the schedule hereto.

PAVITHRA WANNIARACHCHI,
Minister of Power and Energy.

29th September, 2014.

SCHEDULE

Land depicted in the tracing No. CEB/MOGL/LA/03 dated 18.04.2013 prepared by Ceylon Electricity Board in total extent of 3.063 hectares, situated in No. 1076 of Sinhapura G.N division in the Divisional Secretary division of Uda Palatha, in the Kandy District, in the Central Province, in the Island of Sri Lanka and bounded as follows.

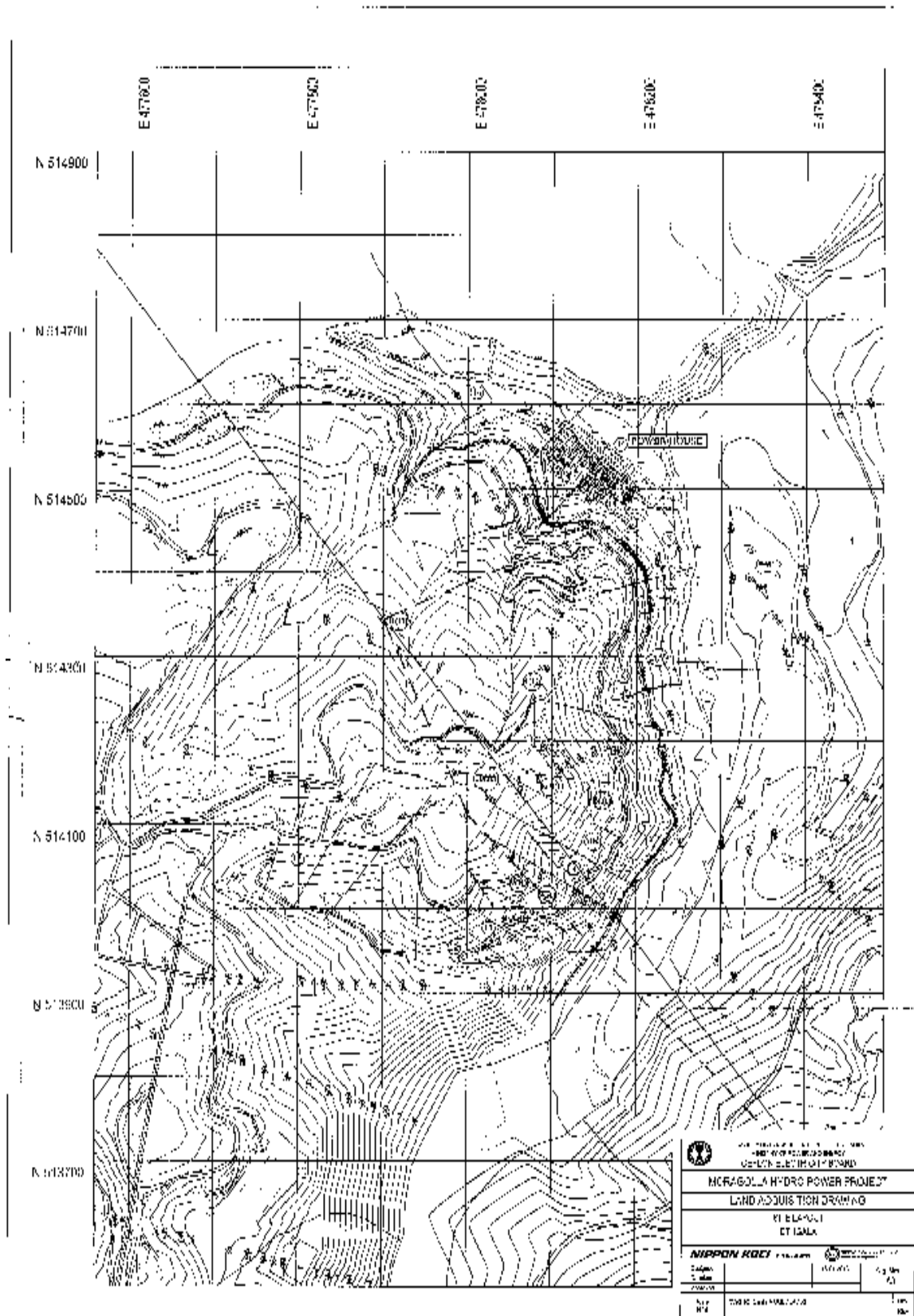
1. Lot No. 04 – Land extent 0.405 hectares
North : Land of A. R. Senevirathne ;
East : Dunhida Ela ;
West : Dunhida road ;
South : Land of R. Raboseen.
Claimed by : V. D. G. Nanayakkara.
2. Lot No. 05(A) – Land extent 0.152 hectares
North : Land of A. R. Senevirathne ;
East : Dunhida road ;
West : Parallel line, 25m away from the Dunhida road ;
South : Land of K. N. S. Chandrakanthi.
Claimed by : H. M. Francis.
3. Lot No. 05(B) – Land extent 0.152 hectares
North : Land of K. N. S. Chandrakanthi ;
East : Dunhida road ;
West : Contour line of 575m MSL ;
South : Land of M. Somawathi.
Claimed by : H. M. Francis.
4. Lot No. 06(A) – Land extent 0.126 hectares
North : Land of H. M. Francis ;
East : Dunhida road ;
West : Contour line of 570m MSL ;
South : Land of H. M. Francis.
Claimed by : K. N. S. Chandrakanthi.

-
5. Lot No. 06 (B) – Land extent 0.116 hectares
- North : Land of H. M. Francis ;
 East : Contour line of 590m MSL ;
 West : Land of E. H. A. De Silva ;
 South : Land of H. M. Francis.
- Claimed by : K. N. S. Chandrakanthi.
6. Lot No. 09 (A) – Land extent 0.126 hectares
- North : Land of M. Somawathi ;
 East : Dunhida road ;
 West : Parallel line, 55m away from the Dunhida road ;
 South : Land of E. H. A. De Silva.
- Claimed by : M. Walaliyadda.
7. Lot No. 09 (B) – Land extent 0.152 hectares
- North : Land of M. Somawathi ;
 East : Contour line of 560m MSL ;
 West : Contour line of 570m MSL ;
 South : Land of E. H. A. De Silva.
- Claimed by : M. Walaliyadda.
8. Lot No. 01 (A) – Land extent 0.405 hectares
- North : Land of Thilak Abesinghe ;
 East : Mahaweli river ;
 West : Dunhida Ela reservation ;
 South : Land of R. Raboseen.
- Claimed by : A. R. Senevirathne.
9. Lot No. 01 (B) – Land extent 0.076 hectares
- North : Land of Thilak Abesinghe ;
 East : Dunhida Ela preserve ;
 West : Parallel line, 20m away from the Dunhida road ;
 South : Land of V. D. G. Nanayakkara.
- Claimed by : A. R. Senevirathne.
10. Lot No. 01 (C) – Land extent 0.05 hectares
- North : Contour line of 565m MSL ;
 East : Gravel road ;
 West : Stream ;
 South : Land of E. H. A. De Silva.
- Claimed by : A. R. Senevirathne.
11. Lot No. 10 (B) – Land extent 0.076 hectares
- North : Land of M. Walaliyadda ;
 East : Dunhida road ;
 West : Contour line of 560m MSL ;
 South : Parallel line, 25m away from the land of M. Walaliyadda.
- Claimed by : E. H. A. De Silva.

12. Lot No. 10 (A) – Land extent 0.5 hectares
North : Gravel road ;
East : Lands of K. N. S. Chandrakanthi, H. M. Francis and M. Somawathi ;
West : Parallel line, 50m away from the land of K. N. S. Chandrakanthi ;
South : Contour line of 600m MSL.
Claimed by : E. H. A. De Silva.
13. Lot No. 13 – Land extent 0.435 hectares
North : Stream ;
East : Land of Thilak Abesinghe ;
West : Stream and Dunhida road ;
South : Dunhida road.
Claimed by : N. T. Samarasinghe.
14. Lot No. 02 – Land extent 0.038 hectares
North : Dunhida road and Stream ;
East : Dunhida road ;
West : Parallel line, 20m away from the Dunhida road ;
South : Land of A. R. Senevirathne.
Claimed by : Ananda Jayawardana.
15. Lot No. 08 – Land extent 0.202 hectares
North : Land of H. M. Francis ;
East : Dunhida road ;
West : Contour line of 570m MSL ;
South : Land of M. Walaliyadda.
Claimed by : M. Somawathi.
16. Lot No. 01 (D) – Land extent 0.002 hectares
Location : 05m x 05m square land located on 140m away from the tower No.03 toward the tower No.04 of 132kv transmission line ;
Claimed by : A. R. Senevirathna.
17. Lot No. 05 (C) – Land extent 0.05 hectares
North : Land of A. R. Senevirathne ;
East : Contour line of 570m MSL ;
West : Land of E. H. A. De Silva ;
South : Land of K. N. S. Chandrakanthi.
Claimed by : H. M. Francis.

8A

I කොටස : (I) ඡේදය - ශ්‍රී ලංකා ප්‍රජාතාන්ත්‍රික සමාජවාදී ජනරජයේ අති විශේෂ ගැසට් පත්‍රය - 2014.10.10
 PART I : SEC. (I) - GAZETTE EXTRAORDINARY OF THE DEMOCRATIC SOCIALIST REPUBLIC OF SRI LANKA - 10.10.2014



CEYLON ELECTRICITY BOARD ACT, No. 17 OF 1969

Order under Section 57

BY VIRTUE of the powers vested in me by Section 57 of the Ceylon Electricity Board Act No. 17 of 1969, I, Pavithra Wanniarachchi, Minister of Power and Energy, do by this order, approve the proposed acquisition of lands required by the Ceylon Electricity Board and described in the schedule hereto.

PAVITHRA WANNIARACHCHI,
Minister of Power and Energy.

29th September, 2014.

SCHEDULE

Land depicted in the tracing No. CEB/MOGL/LA/01 dated 2013.04.18 prepared by Ceylon Electricity Board in total extent of 2.046 hectares, situated in No. 1072 of Ulapone South GN division in the Divisional Secretary division of Ganga Ihala Korale, in the Kandy District, in the Central Province, in the Island of Sri Lanka and bounded as follows.

1. Lot No. 01 – Land extent 0.124 hectares
North : Land of A. Sahabdeen ;
East : Mahaweli river ;
West : Contour line of 551m MSL ;
South : Bridge.
Claimed by : M. M. M. Najeeb.
2. Lot No. 02 – Land extent 0.025 hectares
North : Land of M. S. M. Musadik ;
East : Mahaweli river ;
West : Contour line of 551m MSL ;
South : Land of M. M. M. Najeeb.
Claimed by : A. Sahabdeen.
3. Lot No. 03 – Land extent 0.109 hectares
North : Land of A. Rauf ;
East : Mahaweli river ;
West : Contour line of 551m MSL ;
South : Land of A. Sahabdeen.
Claimed by : M. S. M. Musadik.
4. Lot No. 04 – Land extent 0.109 hectares
North : Land of A. A. Wahit ;
East : Mahaweli river ;
West : Contour line of 551m MSL ;
South : Land of M. S. M. Musadik.
Claimed by : A. Rauf.

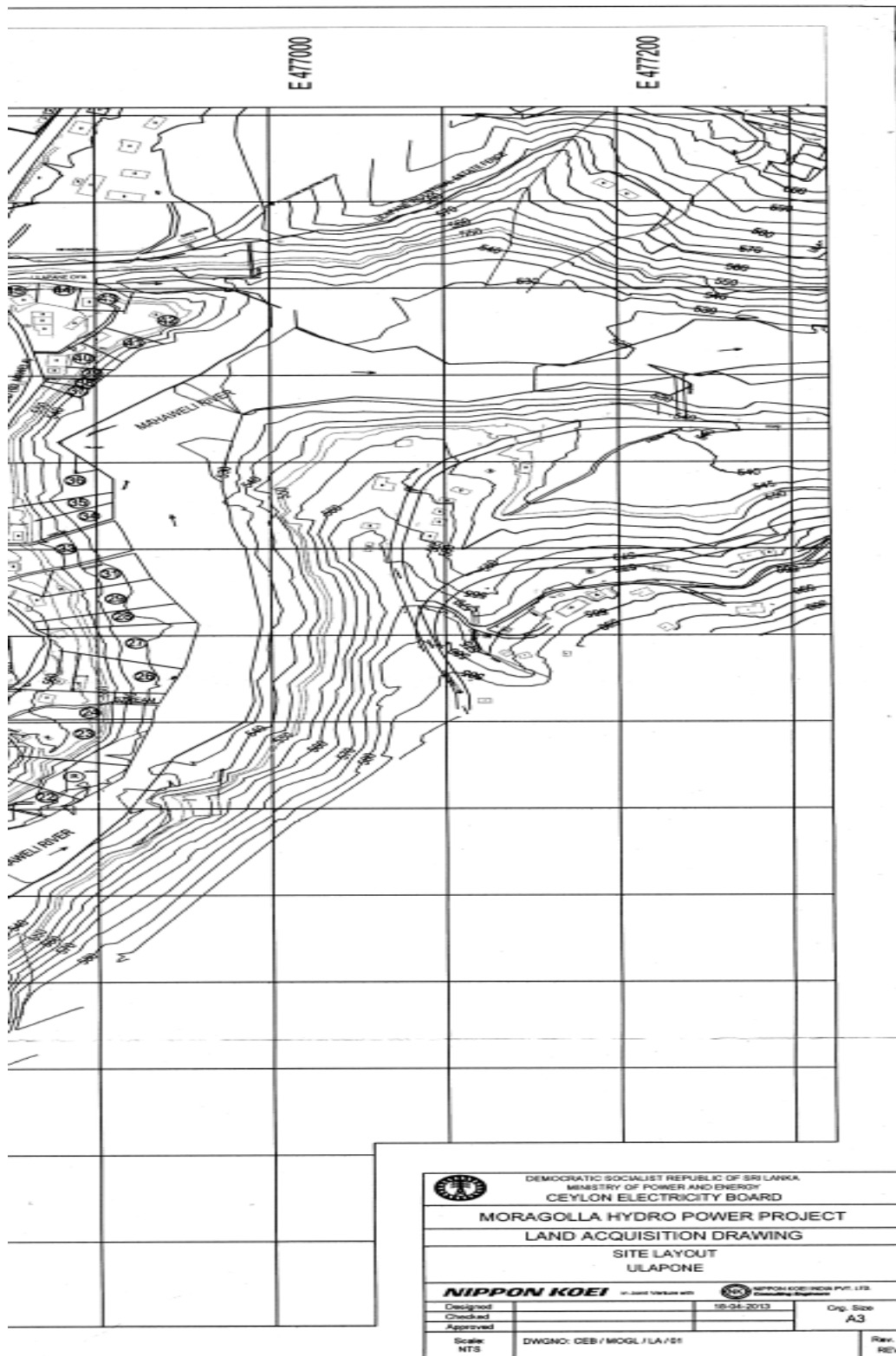
5. Lot No. 05 – Land extent 0.089 hectares
 North : Land of S. V. Krishnamoorthi ;
 East : Mahaweli river ;
 West : Contour line of 551m MSL ;
 South : Land of A. Rauf.
 Claimed by : A. A. Wahit.
6. Lot No. 09 – Land extent 0.127 hectares
 North : Land of Malik Lowrance Daniel ;
 East : Mahaweli river ;
 West : Contour line of 551m MSL ;
 South : Land of A. Wahit.
 Claimed by : S. V. Krishnamoorthi.
7. Lot No. 10 – Land extent 0.025 hectares
 North : Land of W. A. Jayarathna ;
 East : Mahaweli river ;
 West : Contour line of 551m MSL ;
 South : Land of S. V. Krishnamoorthi.
 Claimed by : Malik Lowrance Daniel.
8. Lot No. 11 – Land extent 0.101 hectares
 North : Stream ;
 East : Mahaweli river ;
 West : Contour line of 551m MSL ;
 South : Land of Malik Lowrance Daniel.
 Claimed by : W. A. Jayarathna.
9. Lot No. 12 – Land extent 0.064 hectares
 North : Land of Anura Wanigarathne ;
 East : Mahaweli river ;
 West : Contour line of 551m MSL ;
 South : Stream.
 Claimed by : M. K. Ganga Kumari.
10. Lot No. 13 – Land extent 0.089 hectares
 North : Land of A. B. V. Sheran Ranjith Kumara ;
 East : Mahaweli river ;
 West : Contour line of 551m MSL ;
 South : Land of M. K. Ganga Kumari.
 Claimed by : Anura Wanigarathna.
11. Lot No. 14 – Land extent 0.018 hectares
 North : Land of W. A. Ajith Kumara ;
 East : Mahaweli river ;
 West : Contour line of 551m MSL ;
 South : Land of Anura Wanigarathne.
 Claimed by : A. B. V. Sheran Ranjith Kumara.

12. Lot No. 15 – Land extent 0.089 hectares
 North : Land of V. Rajarathnam ;
 East : Mahaweli river ;
 West : Contour line of 551m MSL ;
 South : Land of A. B. V. Sheran Ranjith Kumara.
 Claimed by : W. A. Ajith Kumara.
13. Lot No. 16 – Land extent 0.063 hectares
 North : Land of K. G. Karunarathne ;
 East : Mahaweli river ;
 West : Contour line of 551m MSL ;
 South : Land of W. A. Ajith Kumara.
 Claimed by : V. Rajarathnam.
14. Lot No. 17 – Land extent 0.038 hectares
 North : Land of H. G. K. Amarasiri ;
 East : Mahaweli river ;
 West : Contour line of 551m MSL ;
 South : Land of V. Rajarathnam.
 Claimed by : K. G. Karunarathne.
15. Lot No. 19 – Land extent 0.025 hectares
 North : Land of R. A. C. Ranasinghe ;
 East : Mahaweli river ;
 West : Contour line of 551m MSL ;
 South : Land of K. G. Karunarathne.
 Claimed by : H. G. K. Amarasiri.
16. Lot No. 20 – Land extent 0.008 hectares
 North : Land of R. A. Somarathna ;
 East : Mahaweli river ;
 West : Contour line of 551m MSL ;
 South : Land of H. G. K. Amarasiri.
 Claimed by : R. A. C. Ranasinghe.
17. Lot No. 21 – Land extent 0.02 hectares
 North : Stream ;
 East : Mahaweli river ;
 West : Contour line of 551m MSL ;
 South : Land of R. A. C. Ranasinghe.
 Claimed by : R. A. Somarathna.
18. Lot No. 22 – Land extent 0.025 hectares
 North : Reservation ;
 East : Mahaweli river ;
 West : Contour line of 551m MSL ;
 South : Stream.
 Claimed by : D. C. G. Weerasinhe.

19. Lot No. 23 – Land extent 0.038 hectares
 - North : Land of S. P. A. Surendra Devi and R. A. Wijesinhe ;
 - East : Mahaweli river ;
 - West : Contour line of 551m MSL ;
 - South : Reservation.
 - Claimed by : L. M. Dingiri Manike.
20. Lot No. 24 – Land extent 0.101 hectares
 - North : Land of S. G. Seelawathi ;
 - East : Mahaweli river ;
 - West : Contour line of 551m MSL ;
 - South : Land of L. M. Dingiri Manike.
 - Claimed by : S. P. A. Surendra Devi and R. A. Wijesinhe.
21. Lot No. 26 – Land extent 0.101 hectares
 - North : Land of T. L. R. Liyanage and A. S. P. Kumara Perera ;
 - East : Mahaweli river ;
 - West : Contour line of 551m MSL ;
 - South : Land of S. P. A. Surendra Devi and R. A. Wijesinhe.
 - Claimed by : S. G. Seelawathi.
22. Lot No. 27 – Land extent 0.064 hectares
 - North : Land of W. M. Sugandika Weerasinghe ;
 - East : Mahaweli river ;
 - West : Contour line of 551m MSL ;
 - South : Land of S. G. Seelawathi.
 - Claimed by : T. L. R. Liyanage and A. S. P. Kumara Perera.
23. Lot No. 28 – Land extent 0.05 hectares
 - North : Land of W. M. Anil Weerasinghe ;
 - East : Mahaweli river ;
 - West : Contour line of 551m MSL ;
 - South : Land of T. L. R. Liyanage and A. S. P. Kumara Perera.
 - Claimed by : W. M. Sugandika Weerasinghe.
24. Lot No. 29 – Land extent 0.025 hectares
 - North : Land of Indika Wishwajith Weerasinghe ;
 - East : Mahaweli river ;
 - West : Contour line of 551m MSL ;
 - South : Land of W. M. Sugandika Weerasinghe.
 - Claimed by : W. M. Anil Weerasinghe.
25. Lot No. 31 – Land extent 0.025 hectares
 - North : Stream ;
 - East : Mahaweli river ;
 - West : Contour line of 551m MSL ;
 - South : Land of W. M. Anil Weerasinghe.
 - Claimed by : Indika Wishwajith Weerasinghe.

26. Lot No. 33 – Land extent 0.101 hectares
 North : Stream ;
 East : Mahaweli river ;
 West : Contour line of 551m MSL ;
 South : Stream.
 Claimed by : Nimal Sujewa.
27. Lot No. 34 – Land extent 0.101 hectares
 North : Land of Abbi Mohomad Hashan and M. M. R. Mohomad ;
 East : Mahaweli river ;
 West : Contour line of 551m MSL ;
 South : Stream.
 Claimed by : R. M. Sumanadasa.
28. Lot No. 35 – Land extent 0.013 hectares
 North : Land of W. K. A. J. Wanigarathne ;
 East : Mahaweli river ;
 West : Contour line of 551m MSL ;
 South : Land of R. M. Sumanadasa.
 Claimed by : Abbi Mohomad Hashan and M. M. R. Mohomad.
29. Lot No. 36 – Land extent 0.013 hectares
 North : Reservation ;
 East : Mahaweli river ;
 West : Contour line of 551m MSL ;
 South : Land of Abbi Mohomad Hashan and M. M. R. Mohomad.
 Claimed by : W. K. A. J. Wanigarathne.
30. Lot No. 37 – Land extent 0.025 hectares
 North : Land of A. S. B. J. Egodagedara ;
 East : Mahaweli river ;
 West : Contour line of 551m MSL ;
 South : Reservation.
 Claimed by : D. V. Egodagedara.
31. Lot No. 38 – Land extent 0.01 hectares
 North : Land of K. K. Basnayake ;
 East : Mahaweli river ;
 West : Contour line of 551m MSL ;
 South : Land of D. V. Egodagedara.
 Claimed by : A. S. B. J. Egodagedara.
32. Lot No. 39 – Land extent 0.013 hectares
 North : Land of K. A. D. R. J. Wanigarathne ;
 East : Mahaweli river ;
 West : Contour line of 551m MSL ;
 South : Land of A. S. B. J. Egodagedara.
 Claimed by : K. K. Basnayake.

33. Lot No. 40 – Land extent 0.013 hectares
North : Land of A. S. B. K. Egodagedara ;
East : Mahaweli river ;
West : Contour line of 551m MSL ;
South : Land of K. K. Basnayake.
Claimed by : K. A. D. R. J. Wanigarathne.
34. Lot No. 41 – Land extent 0.008 hectares
North : Land of D. G. S. Wasantha Kumara ;
East : Mahaweli river ;
West : Contour line of 551m MSL ;
South : Land of K. A. D. R. J. Wanigarathne.
Claimed by : A. S. B. K. Egodagedara.
35. Lot No. 42 – Land extent 0.038 hectares
North : Ulapane Oya ;
East : Mahaweli river ;
West : Contour line of 551m MSL ;
South : Land of A. S. B. K. Egodagedara.
Claimed by : D. G. S. Wasantha Kumara.
36. Lot No. 43 – Land extent 0.03 hectares
North : Ulapane Oya ;
East : Land of D. G. S. Wasantha Kumara ;
West : Land of W. A. Rohitha Jayawardhana Thushara ;
South : Contour line of 551m MSL.
Claimed by : Vinodani Alwis Wijewickrama.
37. Lot No. 44 – Land extent 0.018 hectares
North : Ulapane Oya ;
East : Land of Vinodani Alwis Wijewickrama ;
West : Land of B. L. Ranjith Upali ;
South : Contour line of 551m MSL.
Claimed by : W. A. Rohitha Jayawardana Thushara.
38. Lot No. 45 – Land extent 0.01 hectares
North : Ulapane Oya ;
East : Land of W. A. Rohitha jayawardana Thushara ;
West : Main road ;
South : Contour line of 551m MSL.
Claimed by : B. L. Ranjith Upali.
39. Lot No. 46 – Land extent 0.101 hectares
North : Concrete Bridge ;
East : Mahaweli river ;
West : Contour line of 551m MSL ;
South : Old road.
Claimed by : Hin Manike and Podi Manike.



CEYLON ELECTRICITY BOARD ACT, No. 17 OF 1969

Order under Section 57

BY VIRTUE of the powers vested in me by section 57 of the Ceylon Electricity Board Act No. 17 of 1969, I, Pavithra Wanniarachchi, Minister of Power and Energy, do by this order, approve the proposed acquisition of lands required by the Ceylon Electricity Board and described in the schedule hereto.

PAVITHRA WANNIARACHCHI,
Minister of Power and Energy.

29th September, 2014.

SCHEDULE

Land depicted in the tracing No. CEB/MOGL/LA/02 dated 2013.04.18 prepared by Ceylon Electricity Board in total extent of 9.981 hectares, situated in No. 1188 of Weliganga GN division in the Divisional Secretary division of Uda Palatha, in the Kandy District, in the Central Province, in the Island of Sri Lanka and bounded as follows.

1. Lot No. 01 – Land extent 0.202 hectares
North : Land of M. G. Pushpa Gunathunga ;
East : Mahaweli river ;
West : Main road ;
South : Mahaweli river.
Claimed by : P. G. K. P. Parackramage.
2. Lot No. 02 – Land extent 0.152 hectares
North : Land of K. G. Dayarathna ;
East : Main road ;
West : Mahaweli river ;
South : Mahaweli river and land of P. G. K. P. Parackramage.
Claimed by : M. G. Pushpa Gunathunga.
3. Lot No. 03 – Land extent 0.25 hectares
North : Land of M. G. Gnanappu ;
East : Contour line of 551m MSL ;
West : Mahaweli river ;
South : Land of M. G. Pushpa Gunathunga.
Claimed by : K. G. Dayarathna.
4. Lot No. 04 – Land extent 0.101 hectares
North : Land of P. G. R. R. Parackramage ;
East : Contour line of 551m MSL ;
West : Mahaweli river ;
South : Land of K. G. Dayarathne.
Claimed by : M. G. Gnanappu.

5. Lot No. 05 – Land extent 0.202 hectares
 North : Mahaweli river ;
 East : Main road ;
 West : Mahaweli river ;
 South : Land of M. G. Gnanappu.
 Claimed by : P. G. R. R. Parackramage.
6. Lot No. 10 – Land extent 0.094 hectares
 North : Main road ;
 East : Land of M. A. Aberathne ;
 West : Main road ;
 South : Land of Janapriya Udaya Kumara.
 Claimed by : M. A. N. Sarath Kumara.
7. Lot No. 11 – Land extent 0.142 hectares
 North : Main road ;
 East : Land of A. F. M. Nasik ;
 West : Land of M. A. N. Sarath Kumara ;
 South : Land of A. F. M. Nasik and stream.
 Claimed by : M. A. Aberathne.
8. Lot No. 12 – Land extent 0.41 hectares
 North : Main road ;
 East : Land of Thushari Sharmaila Weerakkody ;
 West : Land of M. A. Aberathne ;
 South : Lands of M. G. Gnanappu and R. G. Sonnandare.
 Claimed by : A. F. M. Nasik.
9. Lot No. 38 – Land extent 0.202 hectares
 North : Main road ;
 East : Land of M. G. Rathnasinghe ;
 West : Land of A.F.M. Nasik ;
 South : Land of R. G. Sonnandare.
 Claimed by : Thushari Sharmila Weerakkody.
10. Lot No. 21 – Land extent 0.081 hectares
 North : Main road ;
 East : Land of D.C.G. Weerasinhe ;
 West : Land of Thushari Sharmila Weeraakkody ;
 South : Land of S. P. Dinuka Lankara.
 Claimed by : M. G. Rathnasinghe.
11. Lot No. 22 – Land extent 0.101 hectares
 North : Main road ;
 East : Land of Kirinda Badalge Sumanawathi ;
 West : Land of M. G. Rathnasinghe ;
 South : Land of S. P. Dinuka Lankara.
 Claimed by : D. C. G. Weerasinhe.

12. Lot No. 23 – Land extent 0.101 hectares
 North : Mani road ;
 East : Land of M. G. Rathnasinghe ;
 West : Land of D. C. G. Weerasinhe ;
 South : Land of S. P. Dinuka Lankara.
 Claimed by : Kirinda Badalge Sumanawathi.
13. Lot No. 24 – Land extent 0.101 hectares
 North : Mani road ;
 East : Land of M. G. Thilakarathne ;
 West : Land of Kirinda Badalge Sumanawathi ;
 South : Land of S. P. Dinuka Lankara.
 Claimed by : Thushari Manjula Weerakkody.
14. Lot No. 25 – Land extent 0.094 hectares
 North : Mani road ;
 East : Land of M. W. A. Abewicrama ;
 West : Land of Thushari Manjula Weerakkody ;
 South : Land of S. P. Dinuka Lankara.
 Claimed by : M. G. Thilakarathne.
15. Lot No. 26 – Land extent 0.101 hectares
 North : Mani road ;
 East : Land of K. D. L. D. Nanayakkara ;
 West : Land of M. G. Thilakarathne ;
 South : Gravel road.
 Claimed by : M. W. A. Abewicrama.
16. Lot No. 27 – Land extent 0.104 hectares
 North : Mani road ;
 East : Land of W. P. K. Dayawansha ;
 West : Land of M. W. A. Abewicrama ;
 South : Gravel road.
 Claimed by : K. D. L. D. Nanayakkara.
17. Lot No. 28 – Land extent 0.152 hectares
 North : Mani road ;
 East : Land of P. P. S. Perera ;
 West : Land of K. D. L. D. Nanayakkara ;
 South : Gravel road.
 Claimed by : W. P. K. Dayawansha.
18. Lot No. 29 – Land extent 0.316 hectares
 North : Mani road ;
 East : Land of N. G. Premathunga ;
 West : Land of W. P. K. Dayawansha ;
 South : Gravel road.
 Claimed by : P. P. S. Perera.

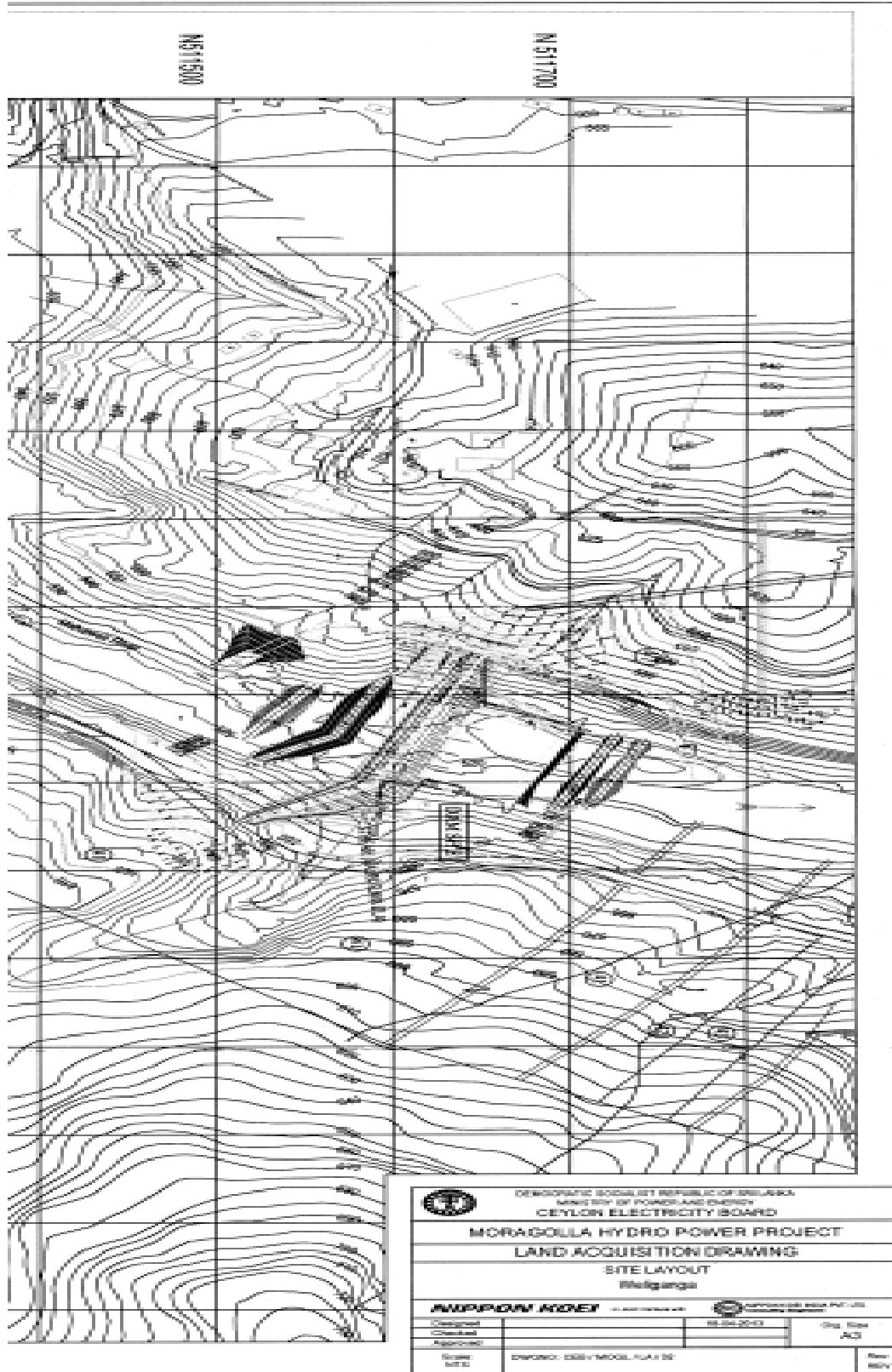
19. Lot No. 30 – Land extent 0.395 hectares
 North : Stream ;
 East : Stream ;
 West : Land of P. P. S. Perear ;
 South : Gravel road.
 Claimed by : N. G. Premathunga.
20. Lot No. 4 (A) – Land extent 0.202 hectares
 North : Parallel line, 40m away from the gravel road ;
 East : Land of R. G. Sonnandare ;
 West : Reservation ;
 South : Parallel line, 20m away from the gravel road.
 Claimed by : M. G. Gnanappu.
21. Lot No. 14 – Land extent 0.038 hectares
 North : Parallel line, 50m away from the gravel road ;
 East : Land of S. P. Dinuka Lankara ;
 West : Land of M. G. Gnanappu ;
 South : Parallel line, 30m away from the gravel road.
 Claimed by : R. G. Sonnandare and W. G. Jayawardana.
22. Lot No. 15 – Land extent 0.05 hectares
 North : Parallel line, 40m away from the gravel road ;
 East : Land of W. M. A. Abewicrama ;
 West : Land of R. G. Sonnandare ;
 South : Parallel line, 30m away from the gravel road.
 Claimed by : S. P. Dinuka Lankara.
23. Lot No. 37 (A) – Land extent 0.405 hectares
 North : Stream ;
 East : Land of L. R. M. Karunawathi ;
 West : Stream ;
 South : Stream.
 Claimed by : Y. G. Thilakarathne.
24. Lot No. 36 – Land extent 0.367 hectares
 North : Stream ;
 East : Land of W. A. Damith Samaraweera ;
 West : Land of Y. G. Thilakarathne ;
 South : Land of W. A. Damith Samaraweera.
 Claimed by : L. R. M. Karunawathi.
25. Lot No. 35 – Land extent 0.607 hectares
 North : Stream ;
 East : Sooriyagodawatta ;
 West : Land of L. R. M. Karunawathi ;
 South : Stream.
 Claimed by : W. A. Damith Samaraweera.

26. Lot No. 37 (B) – Land extent 0.405 hectares
- North : Land of W. A. N. J. Wijethunga ;
East : Land of W. A. N. J. Wijethunga ;
West : Land of M. A. Karunarathne ;
South : Stream.
- Claimed by : Y. G. Thilakarathne.
27. Lot No. 39 – Land extent 0.101 hectares
- North : Land of W. A. N. J. Wijethunga ;
East : Land of Y. G. Thilakarathne ;
West : Main road ;
South : Land of Y. G. Thilakarathne.
- Claimed by : M. A. Karunarathne.
28. Lot No. 41 – Land extent 0.152 hectares
- North : Parallel line, 175m away from the Galkotuwa stream ;
East : Parallel line, 75m away from the main road ;
West : Main road ;
South : Stream.
- Claimed by : W. A. N. J. Wijethunga.
29. Lot No. 40 – Land extent 0.101 hectares
- North : Land of D. S. K. Jayasundara ;
East : Stream ;
West : Main road ;
South : Land of M. G. Nandawathi.
- Claimed by : Kithsiri Vipula Bandara.
30. Lot No. 33 – Land extent 0.025 hectares
- North : Stream ;
East : Land of W. A. Samaraweera ;
West : Land of N. G. Premathunga ;
South : Parallel line, 25m away from the gravel road.
- Claimed by : H. M. Chandrapala.
31. Lot No. 35 (A) – Land extent 0.607 hectares
- North : Land of L. R. M. Karunawathi ;
East : Gravel road ;
West : Land of Y. G. Thilakarathne ;
South : Stream.
- Claimed by : W. A. Damith Samaraweera.
32. Lot No. 41 (A) – Land extent 2.02 hectares
- North : Parallel line, 125m away from the southern boundary of land ;
East : Sooriyagodawatta ;
West : Main road ;
South : Stream and lands of Y. G. Thilakarathna, M. A. Karunarathna.
- Claimed by : W. A. N. J. Wijethunga.

33. Lot No. 48 – Land extent 1.5 hectares
- North : Parallel line, 80m away from the southern boundary of land ;
East : Parallel line, 210m away from the Stream ;
West : Stream ;
South : Land of W. A. Damith Samaraweera.
Claimed by : T. L. Fernando.
34. Lot No. 09 – Land extent 0.05 hectares
- North : Contour line of 551m MSL ;
East : Land of M. A. Aberathne ;
West : Land of P. G. Premarathne ;
South : Land of M. G. Gnanappu.
Claimed by : Janapriya Udaya Kumara.
35. Lot No. 08 – Land extent 0.05 hectares
- North : Contour line of 551m MSL ;
East : Land of Janapriya Udaya Kumara ;
West : Contour line of 551m MSL ;
South : Land of M. G. Gnanappu
Claimed by : P. G. Premarathne.

22A

I කොටස : (I) ඡේදය - ශ්‍රී ලංකා ප්‍රජාතාන්ත්‍රික සමාජවාදී ජනරජයේ අති විශේෂ ගැසට් පත්‍රය - 2014.10.10
PART I : SEC. (I) - GAZETTE EXTRAORDINARY OF THE DEMOCRATIC SOCIALIST REPUBLIC OF SRI LANKA - 10.10.2014



10-925/5