

ශ්‍රී ලංකා ප්‍රජාතාන්ත්‍රික සමාජවාදී ජනරජයේ ගැසට් පත්‍රය
අති විශේෂ

The Gazette of the Democratic Socialist Republic of Sri Lanka
EXTRAORDINARY

අංක 1665/18 - 2010 අගෝස්තු 04 වැනි බදාදා - 2010.08.04
No. 1665/18 - WEDNESDAY, AUGUST 04, 2010

(Published by Authority)

PART I : SECTION (I) — GENERAL

Government Notifications

FISHERIES AND AQUATIC RESOURCES ACT, No. 2 OF 1996

ORDER made by the Minister of Fisheries and Aquatic Resources Development under paragraph (a) of sub-section (1) of Section 31 of the Fisheries and Aquatic Resources Act, No. 2 of 1996.

Dr. RAJITHA SENARATNE,
Minister of Fisheries and Aquatic Resources
Development.

Ministry of Fisheries and Aquatic Resources Development,
Colombo,
30th July, 2010.

Order

The Komari lagoon, Murukkandan lagoon and Thimitta lagoon, situated in the Pothuvil Divisional Secretary's Division, in Ampara District, in the Eastern Province covering the following Grama Niladhari Divisions is designated as a Fishery Management Area :—

<i>Number of Grama Niladhari Divisions</i>	<i>Name of Grama Niladhari Divisions</i>	<i>Name of Lagoon</i>
P 23	Komari I	Komari
P 24	Komari II	Komari
P 24	Komari II	Murukkandan
P 23	Komari I	Thimitta

08-448

FISHERIES AND AQUATIC RESOURCES ACT, No. 2 OF 1996

ORDER made by the Minister of Fisheries and Aquatic Resources Development under paragraph (a) of sub-section (1) of Section 31 of the Fisheries and Aquatic Resources Act, No. 2 of 1996.

Dr. RAJITHA SENARATNE,
Minister of Fisheries and Aquatic Resources
Development.

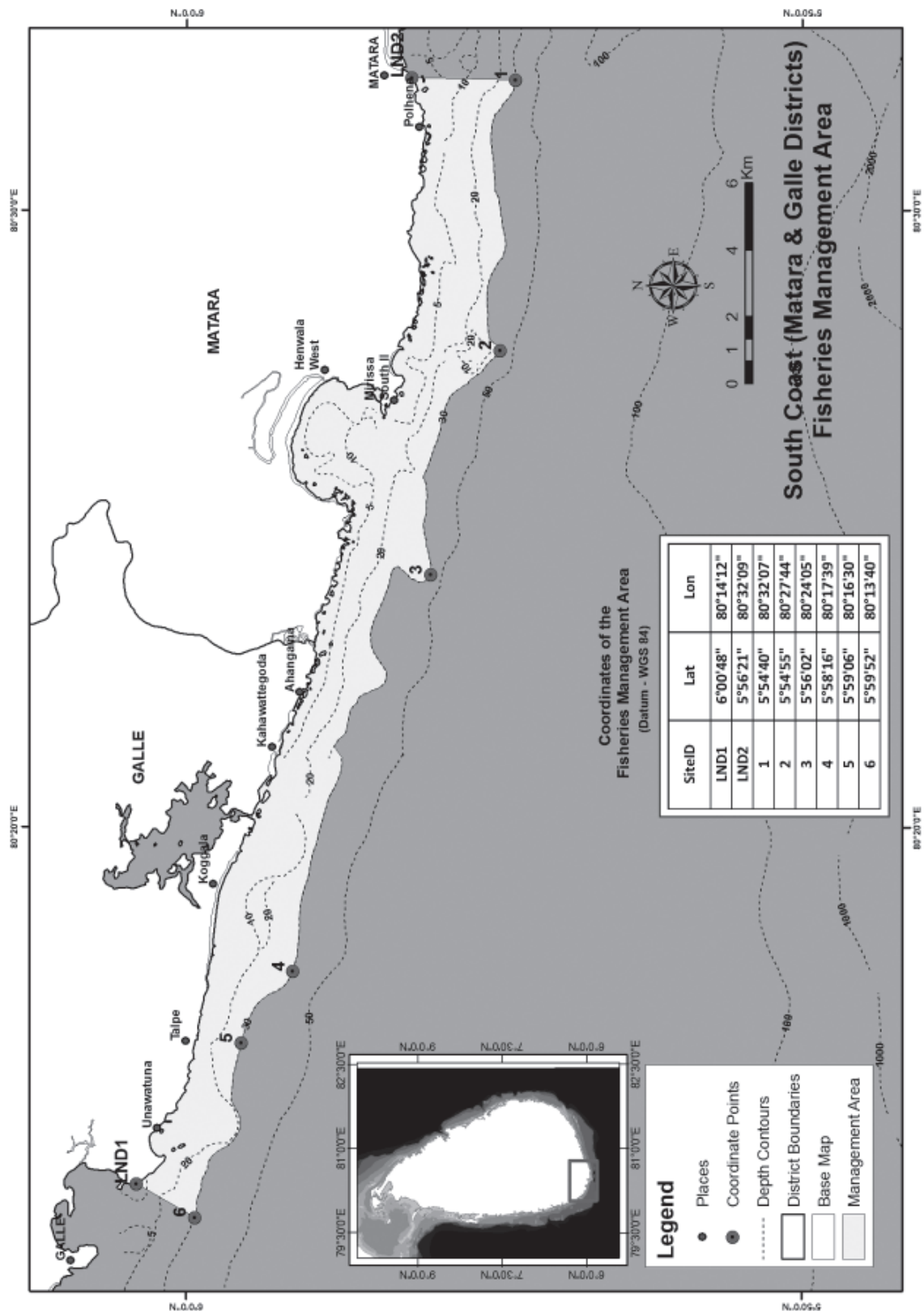
Ministry of Fisheries and Aquatic Resources Development,
Colombo,
30th July, 2010.

Order

The landward coastal stretch covering from Unawatuna (in the Galle District) to Polhena (in the Matara District) with the seaward boundary along the 30m depth contour defined by the co-ordinates given in the following Schedule and depicted in the attached map, situated in the Districts of Matara and Galle in the Southern Province is designated as “South Coast (Matara and Galle Districts) Fisheries Management Area” :-

SCHEDULE

	<i>Site identification</i>	<i>Latitude</i>	<i>Longitude</i>
Landward	LND 1	6° 00' 48"	80° 14' 12"
	LND 2	5° 56' 21"	80° 32' 09"
Seaward	1	5° 54' 40"	80° 32' 07"
	2	5° 54' 55"	80° 27' 44"
	3	5° 56' 02"	80° 24' 05"
	4	5° 58' 16"	80° 17' 39"
	5	5° 59' 06"	80° 16' 30"
	6	5° 59' 52"	80° 13' 40"



FISHERIES AND AQUATIC RESOURCES ACT, No. 2 OF 1996

ORDER made by the Minister of Fisheries and Aquatic Resources Development under paragraph (a) of sub-section (1) of Section 31 of the Fisheries and Aquatic Resources Act, No. 2 of 1996.

Dr. RAJITHA SENARATNE,
Minister of Fisheries and Aquatic Resources
Development.

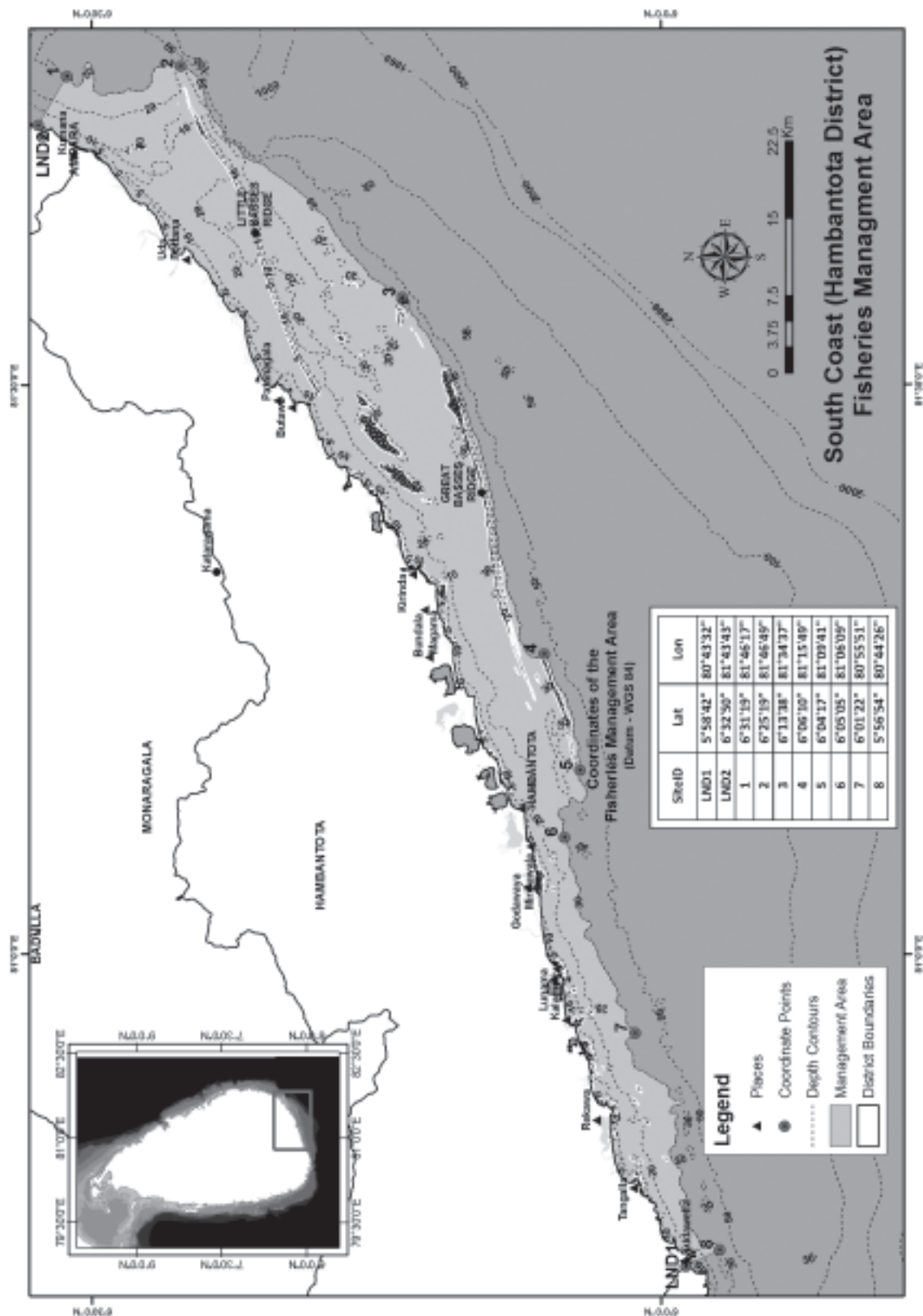
Ministry of Fisheries and Aquatic Resources Development,
Colombo,
30th July, 2010.

Order

The landward coastal stretch covering from Kudawella to Kirinda with the seaward boundary along the 30m depth contour defined by the co-ordinates given in the following Schedule and depicted in the attached map, situated in the Districts of Hambantota in the Southern Province is designated as “South Coast (Hambantota Districts) Fisheries Management Area”:-

SCHEDULE

	<i>Site identification</i>	<i>Latitude</i>	<i>Longitude</i>
Landward limits	LND 1	5° 58' 42"	80° 43' 32"
	LND 2	6° 32' 50"	81° 43' 43"
Seaward limits	1	6° 31' 19"	81° 46' 17"
	2	6° 25' 19"	81° 46' 49"
	3	6° 13' 38"	81° 34' 37"
	4	6° 06' 10"	81° 15' 49"
	5	6° 04' 17"	81° 09' 41"
	6	6° 05' 05"	81° 06' 09"
	7	6° 01' 22"	80° 55' 51"
	8	5° 56' 54"	80° 44' 26"



FISHERIES AND AQUATIC RESOURCES ACT, No. 2 OF 1996

ORDER made by the Minister of Fisheries and Aquatic Resources Development under paragraph (a) of sub-section (1) of Section 31 of the Fisheries and Aquatic Resources Act, No. 2 of 1996.

Dr. RAJITHA SENARATNE,
Minister of Fisheries and Aquatic Resources
Development.

Ministry of Fisheries and Aquatic Resources Development,
Colombo,
30th July, 2010.

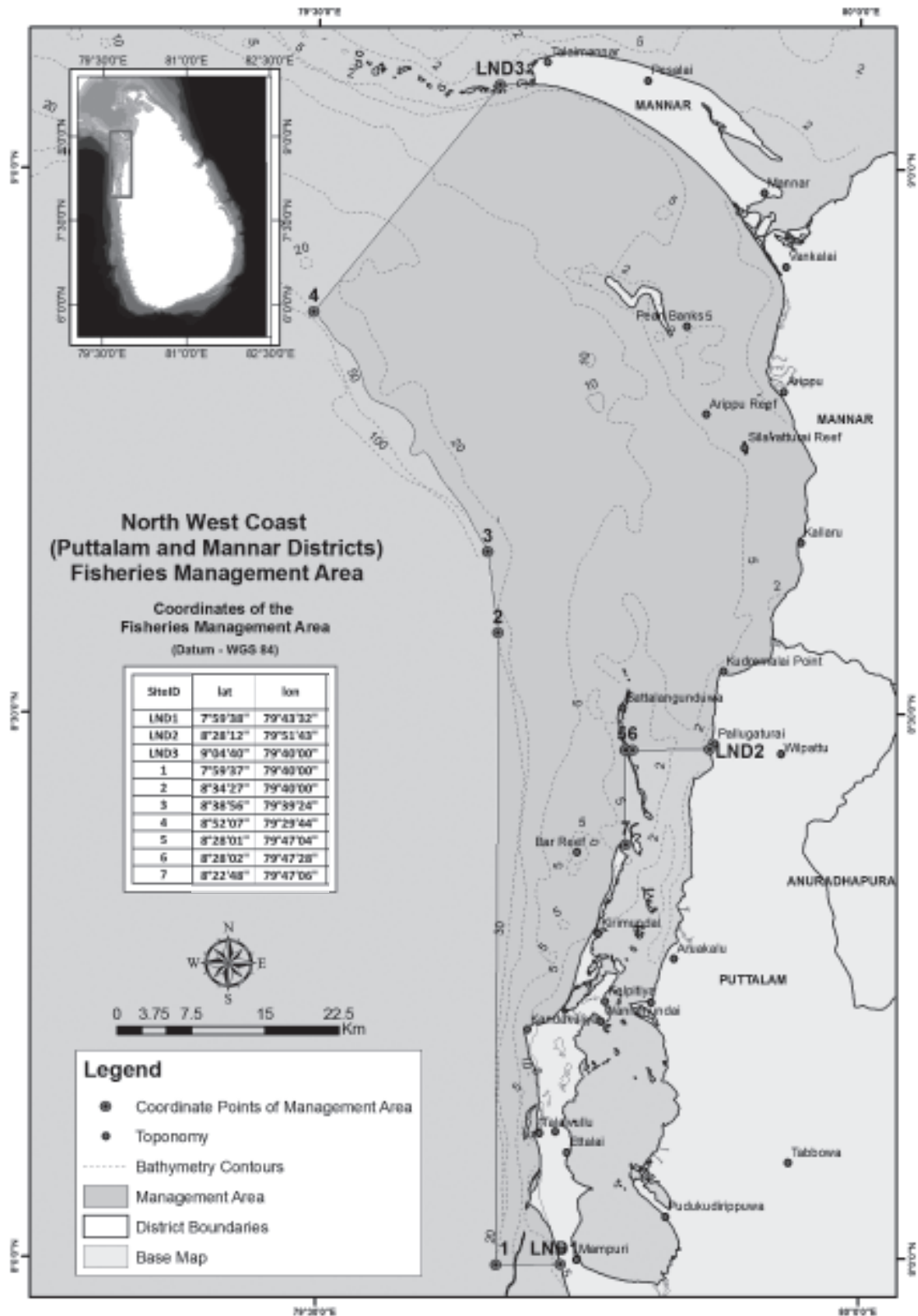
Order

The landward coastal stretch covering from Mampuri (in the Puttalam District) to Talaimannar (in the Mannar District) with the seaward boundary along the 30m depth contour defined by the co-ordinates given in the following Schedule and depicted in the attached map excluding Portugal Bay, Dutch Bay and Puttalam Lagoon, situated in the Districts of Puttalam and Mannar in the North western and Northern Province respectively, is designated as “North West Coast (Puttalam and Mannar Districts) Fisheries Management Area” :-

SCHEDULE

	<i>Site identification</i>	<i>Latitude</i>	<i>Longitude</i>
Landward	LND 1	7° 59' 38"	79° 43' 32"
	LND 2	8° 28' 12"	79° 51' 43"
	LND 3	9° 04' 40"	79° 40' 00"
Seaward	1	7° 59' 37"	79° 40' 00"
	2	8° 34' 27"	79° 40' 00"
	3	8° 38' 56"	79° 39' 24"
	4	8° 52' 07"	79° 29' 44"
	5	8° 28' 01"	79° 47' 04"
	6	8° 28' 02"	79° 47' 28"
	7	8° 22' 48"	79° 47' 06"

Lon



08-451