

# The Gazette of the Democratic Socialist Republic of Sri Lanka

EXTRAORDINARY

අංක 1877/53 - 2014 අගෝස්තු මස 29 වැනි සිකුරාදා - 2014.08.29 No. 1877/53 - FRIDAY, AUGUST 29, 2014

(Published by Authority)

# PART I : SECTION (I) — GENERAL

### **Government Notifications**

#### SRI LANKA LAND RECLAMATION AND DEVELOPMENT CORPORATION ACT, NO. 15 OF 1968 AS AMENDED BYSRI LANKA LAND RECLAMATION AND DEVELOPMENT CORPORATION (AMENDED) ACT, NO. 35 OF 2006 AND ACT, NO. 52 OF 1982 AND ACT, NO. 27 OF 1976

Order under Section 2(b)1

BY virtue of the powers vested on me in terms of Section 2(b)1 of the Sri Laka Land Reclamation and Development Corporation Act, No. 15 of 1968 as amended by Sri Lanka Land Reclamation and Development Corporation (Amended) Act, No. 35 of 2006 and Act, No. 52 of 1982 and Act, No. 27 of 1976, I, Mahinda Rajapaksa, Minister of Defence and Urban Development through this Order determined and declare, with the concurrence of the subject Minister of Land that, areas described in Schedule  $Mo_1$ - $Mo_{49}$  situated in Moneragala district of the Uva Province to be an area of low lands, marshes, barren or muddy lands for the purpose of this Act. Below mentioned terms and conditions prescribed by the Sri Lanka Land Reclamation and Development Corporation have to be adhered to in carrying out any activity in this area.

MAHINDA RAJAPAKSA, Minister of Defence and Urban Development.

Ministry of Defence and Urban Development, No. 15/5, Baladaksha Mawatha, Colombo 03, 21st August 2014.

#### TERMS AND CONDITIONS

- 1. The written approval of the Sri Lanka Land Reclamation and Development Corporation shall be obtained for filling or developing a portion of land located within any of these declared areas through a request made, using an application issued by the Corporation for that purpose.
- 2. The approval would be granted in terms of the Terms and Conditions recommended by the Planning Committee comprising the officers of the Urban Development Authority, Central Environment Authority, Department of Agrarian Services and following officers of the Sri Lanka Land Reclamation and Development Corporation ; Chief Executive Officer/General Manager, Additional General Manager, Deputy General Manager (Special Projects), Deputy General Manager (Land/Marketing), Deputy General Manager (Research and Designs), Deputy General



This Gazette Extraordinary can be downloaded from www.documents.gov.lk

2A I කොටස : (I) ජෛදය - ශී ලංකා පුජාතාන්තික සමාජවාදී ජනරජයේ අතිවිශෙෂ ගැසට් පතුය - 2014.08.29 Part I : Sec. (I) - GAZETTE EXTRAORDINARY OF THE DEMOCRATIC SOCIALIST REPUBLIC OF SRI LANKA - 29.08.2014

Manager (Drainage and Reclamation) and Chief Legal Officer, (An Officer of the respective Local Authority, of which the land located, will be called where necessary)

- 3. Accordingly in case where such approval is granted under any terms and conditions made by the Sri Lanka Land Reclamation and Development Corporation, every individual who defaults to adhere such terms and conditions could be convicted guilty under the provisons of this Corporation Act.
- 4. In case where the land proposed for development is a paddy land, the approval to be sought in terms of the formal plans and recommendation issued by the Sri Lanka Land Reclamation and Development Corpoation upon the request of the Commissioner of Agrarian Services.
- 5. In case where the land proposed for development is not a paddy land, the Local Authority concerned shall confirm whether the recommendation issued by the Sri Lanka Land Reclamation and Development Corporation to be obtained for any sort of development activity related to land reclamation made within this declared area, prior to grant approval.
- 6. The recommendations of the other institutions concerned to be obtained for the respective development purpose of the land proposed for development.
- 7. Any individual authorized for the activities stipulated in the Act by the Chief Executive Officer of the Sri Lanka Land Reclamation and Development Corporation, shall have the power to access the declared area and anyone who disturbs such access could be convicted guilty under the provisions of the Sri Lanka Land Reclamation and Development Corporation Act.
- 8. Every individual who does not adhere to the terms and conditions published through this Gazette Notification, is guilty under the Sri Lanka Land Reclamation and Development Corporation Act.
- 9. The terms and conditions presently imposed and the terms and conditions that will be imposed in this connection in the future shall be adhere to.

#### UVA PROVINCE-MONERAGALA DISTRICT

# Schedule Mo<sub>1</sub>

Low lands, marshes, barren or muddy lands situated in the Pradeshiya Sabha limits of Madulla and the Divisional Secretary's Division of Madulla in Moneragala District of Uva Province and bounded as follows :

North : Provincial boundary of Uva and Eastern Provinces ;
East : Provincial boundary of Uva and Eastern Provinces ;
South : Namal Oya, road from Dumpandurawa bridge to Rathmalgahaella bridge ;
West : Olinda Oya and Rambukkan Oya.

#### Schedule (Mo<sub>2</sub>)

Low lands, marshes, barren or muddy lands situated in the Pradeshiya Sabha limits of Madulla and Bibile and the Divisional Secretary's Divisions of Madulla and Bibile in Moneragala District of Uva Province and bounded as follows :

- North:Provincial boundary of Uva and Eastern Provinces ;East:Rambukkan Oya and Olinda Oya ;South:Road from Rathmalgahaella bridge to Bulupitiya ;
- West : Old stone wall road from Bulupitiya to the provincial boundary of Uva and Eastern Provinces.

#### Schedule (Mo<sub>3</sub>)

Low lands, marshes, barren or muddy lands situated in the Pradeshiya Sabha limits of Bibile and the Divisional Secretary's Division of Bibile in Moneragala District of Uva Province and bounded as follows :

- North : Provincial boundary of Uva and Eastern Provinces ;
- East : Old stone wall road from the provincial boundry of Uva and Eastern Provinces to Bulupitiya;
- South : Road from Bulupitya bridge to Panmedilla bridge ;
- West : Panmedilla Oya, Thambalane Oya and the provincial boundry of Uva and Eastern Provinces.

#### Schedule (Mo<sub>4</sub>)

Low lands, marshes, barren or muddy lands situated in the Pradeshiya Sabha limits of Bibile and the Divisional Secretary's Division of Bibile in Moneragala District of Uva Province and bounded as follows :

- North : District boundary of Moneragala and Badulla Districts and the Provincial boundary of Uva and Eastern Provinces ;
   East : Thambalane Oya, Panmedilla Oya and the road from Panmedilla bridge to Thallanda junction ;
- South : Road from Thallanda junction to Peradeniya Badulla main road via Bandigoda;
- West : Peredeniya Badulla main road.

Schedule(Mo.

Low lands, marshes, barren or muddy lands situated in the Pradeshiya Sabha limits of Bibile and the Divisional Secretary's Division of Bibile in Moneragala District of Uva Province and bounded as follows :

- North : District boundary of Moneragala and Badulla districts ;
- East : Peradeniya Badulla main road ;
- South : Road from Bibile to the district boundary of Moneragala and Badulla districts via Wegama ;
- West : District boundary of Moneragala and Badulla districts.

Low lands, marshes, barren or muddy lands situated in the Pradeshiya Sabha limits of Bibile and the Divisional Secretary's Division of Bibile in Moneragala District of Uva Province and bounded as follows :

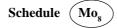
- North : District boundary of Moneragala and Badulla districts and the road from the district boundary of Moneragala and Badulla district to Bibile via Wegama;
   East : Peradeniya-Badulla main road from Bibile to the district boundry of Moneragala and Badulla District;
- South : District boundary of Moneragala and Badulla districts ;
- West : District boundary of Moneragala and Badulla districts.



Low lands, marshes, barren or muddy lands situated in the Pradeshiya Sabha limits of Bibile and Medagama and the Divisional Secretary's Divisions of Bibile and Medagama in Moneragala District of Uva Province and bounded as follows :

- North : Road from Diggalrena (from Peradeniya Badulla main road) to Panmedilla bridge via Bandigoda and Panmedilla bridge ;
- East : Panmedilla Oya and Dahamala Oya ;
- South : Dahamala Oya and road from Dahamala Oya to Yalakumbura via Senpathigama ;
- West : Road from Yalakumbura to Diggalrena via Bibile, Radaliyedda.

4A I කොටස : (I) ජෛදය - ශී ලංකා පුජාතාන්තික සමාජවාදී ජනරජයේ අතිවිශෙෂ ගැසට් පතුය - 2014.08.29 PART I : Sec. (I) - GAZETTE EXTRAORDINARY OF THE DEMOCRATIC SOCIALIST REPUBLIC OF SRI LANKA - 29.08.2014



Low lands, marshes, barren or muddy lands situated in the Pradeshiya Sabha limits of Bibile and Madulla and the Divisional Secretary's Divisions of Bibile and Madulla in Moneragala District of Uva Province and bounded as follows :

- North : Road from Galgamuwa to Dumpadurawa bridge and Namal Oya;
- East : Provincial boundary of Uva and Eastern Provinces ;
- South : Road from Paragahakele bridge to Senenayake reservoir, Senanayake reservoir and Panmedilla Oya;
- West : Panmedilla Oya, road from Panmedilla bridge to Galgamuwa via Bulupitiya, Rathugala

# Schedule Mo<sub>9</sub>

Low lands, marshes, barren or muddy lands situated in the Pradeshiya Sabha limits of Bibile, Madulla and Medagama and the Divisional Secretary's Divisions of Bibile Madulla and Medagama in Moneragala District of Uva Province and bounded as follows :

North	:	Panmedilla Oya and Senenayake reservoir;
East	:	Senenayake reseroir and Pansal Oya;
South	:	Road from Pansal Oya bridge to Dahamala Oya;
West	:	Dahamala Oya and Panmedilla Oya.

# Schedule Mo<sub>10</sub>

Low lands, marshes, barren or muddy lands situated in the Pradeshiya Sabha limits of Madulla and Siyambalanduwa and the Divisional Secretary's Divisions of Madulla and Siyambalanduwa in Moneragala District of Uva Province and bounded as follows :

North	:	Senenayake reservoir and road from Senenayake reservoir to Paragahakele bridge;
East	:	Provincial boundary of Uva and Eastern provinces and Siyambalanduwa - Ampara main road from the
		provincial boundary of Uva and Eastern Provinces to Pallewela;
South	:	Road from Pallewela to Pansal Oya via Galawadiya ;
West	:	Pansal Oya and Senenayake reservoir.

### Schedule (Mo<sub>11</sub>)

Low lands, marshes, barren or muddy lands situated in the Pradeshiya Sabha limits of Medagama and Bibile and the Divisional Secretary's Divisions of Medagama and Bibile in Moneragala District of Uva Province and bounded as follows :

North	:	Road from Yalakumbura to Kotabowe weediya via Senpathigama;
East	:	Road from Kotabowe weediya to Medagama junction via Monarawana;
South	:	Road from Medagama junction to the district boundary of Moneragala and Badulla districts via
		Illukkumbura ;
West	:	District boundary of Moneragala and Badulla districts and road from the district boundary of Moneragala
		and Badulla districts to Yalakumbura

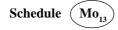


Low lands, marshes, barren or muddy lands situated in the Pradeshiya Sabha limits of Medagama, Madulla and Bibile and the Divisional Secretary's Divisions of Medagama, Madulla and Bibile in Moneragala District of Uva Province and bounded as follows :

North	:	Road from Kotabowe weediya to Batadola kandura ;
East	:	Batadola kandura, Dambe Ova and Namal Ova:

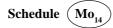
South : Road from Namal Oya bridge to Medagama junction via Aratugaswela;

West : Road from Medagama junction to Kotabowe weediya via Monarawana.



Low lands, marshes, barren or muddy lands situated in the Pradeshiya Sabha limits of Madulla and Siyambalanduwa and the Divisional Secretary's Divisions of Madulla and Siyambalanduwa in Moneragala District of Uva Province and bounded as follows :

- North : Road from Batadola kandura to Buddama via Bandarawadiya, Galwadiya ;
- East : Road from Buddama to Perapitiya via Ambagahapitiya ;
- South : Road from Perapitiya to Namal Oya bridge via Kolladeniya, Elpitiya;
- West : Namal Oya, Damba Oya and Batadola Kandura.



Low lands, marshes, barren or muddy lands situated in the Pradeshiya Sabha limits of Siyambalanduwa and the Divisional Secretary's Division of Siyambalanduwa in Moneragala District of Uva Province and bounded as follows :

- North : Provincial boundary of Uva and Eastern Provinces ;
- East : Provincial boundary of Uva and Eastern Provinces ;
- South : Road from the provincial boundry of Uva and Eastern provinces to Kandauda Panguwa via galwetiya. (Road to Siyambalanduwa - Ampara main road);
- West : Road from Kandauda Panguwa to the provincial boundary of Uva and Eastern provinces via Waragama.

Schedule (Mo<sub>15</sub>

Low lands, marshes, barren or muddy lands situated in the Pradeshiya Sabha limits of Medagama and Badalkumbura and the Divisional Secretary's Divisions of Medagama and Badalkumbura in Moneragala District of Uva Province and bounded as follows :

- North : Road from the district boundry of Moneragala and Badulla district to Medagama junction via Aswedduma ;
- East : Road from Medagama junction to Nakkala via Raththanadeniya;
- South : Passara Moneragala main road from Nakkala to the district boundry of Moneragala and Badulla districts via Badalkumbura ;
- West : District boundry of Moneragala and Badulla districts.

Schedule (Mo<sub>16</sub>)

Low lands, marshes, barren or muddy lands situated in the Pradeshiya Sabha limits of Medagama, Madulla, Moneragala and Badalkumbura and the Divisional Secretary's Divisions of Medagama, Madulla, Moneragala and Badalkumbura in Moneragala District of Uva Province and bounded as follows :

North	:	Road from Medagama to Udumulla via Aratugaswela;
East	:	Road from Udumulla to Ellekona via Dambagalla (up to Rathnapura - Batticaloa main road) and Rathnapura
		- Batticaloa main road from Ellekona to Moneragala;
South	:	Rathnapura - Batticaloa main road from Moneragala to Muppane and Passara - Moneragala main road
		from Muppane to Nakkala ;
West	:	Road from Nakkala to Medagama via Raththanadeniya, Polgahapitiya

8— PG 2155

6A I කොටස : (I) ජෛදය - ශී ලංකා පුජාතාන්තික සමාජවාදී ජනරජයේ අතිවිශෙෂ ගැසට් පතුය - 2014.08.29 PART I : Sec. (I) - GAZETTE EXTRAORDINARY OF THE DEMOCRATIC SOCIALIST REPUBLIC OF SRI LANKA - 29.08.2014

### Schedule Mo<sub>17</sub>

Low lands, marshes, barren or muddy lands situated in the Pradeshiya Sabha limits of Madulla and Siyambalanduwa and the Divisional Secretary's Divisions of Madulla and Siyambalanduwa in Moneragala District of Uva Province and bounded as follows :

North	:	Road from Udumulla to Perapitiya via Kolladeniya;
East	:	Road from Perapitiya to Dombagahawela via Kahagolla ;
South	:	Rathnapura - Batticaloa main road from Dombagahawela to Ellekona via Beraliyapola;
West	:	Road from Ellekona to Udumulla via Dambagaha.

# Schedule Mo<sub>18</sub>

Low lands, marshes, barren or muddy lands situated in the Pradeshiya Sabha limits of Madulla and Siyambalanduwa and the Divisional Secretary's Divisions of Madulla and Siyambalanduwa in Moneragala District of Uva Province and bounded as follows :

North	:	Road from Perapitiya to Pallewella via Waragama (Siyambalanduwa - Ampara main road);
East	:	Siyambalanduwa - Ampara main road from Pallewela to Siyambalanduwa via Kuragammana ;
South	:	Rathnapura - Batticaloa main road from Siyambalanduwa to Dombagahawela via Nugagahakiula;
West	:	Road from Dombagahawela to Perapitiya via Kahagolla.

Schedule (Mo<sub>19</sub>

Low lands, marshes, barren or muddy lands situated in the Pradeshiya Sabha limits of Siyamblanduwa and the Divisional Secretary's Divisions of Siyamblanduwa in Moneragala District of Uva Province and bounded as follows :

North	:	Road from Kandaudapanguwa to the provincial boundry of Uva and Eastern provinces via Galwetiya;
East	:	Provincial boundary of Uva and Eastern provinces;
South	:	Main road from the provincial boundry of Uva and Eastern provinces to Siyambalanduwa via
		Mahakalugolla;
West	:	Siyambalanduwa - Ampara main road from Siyambalanduwa to Kandaudapanaguwa.

#### Schedule (Mo<sub>20</sub>)

Low lands, marshes, barren or muddy lands situated in the Pradeshiya Sabha limits of Wellawaya and the Divisional Secretary's Divisions of Wellawaya in Moneragala District of Uva Province and bounded as follows :

North	:	District boundry of Moneragala and Badulla districts and Wellawaya - Ella main road from the district
		boundary of Moneragala and Badulla districts to Randeniya;
East	:	Wellawaya - Ella main road from Randeniya to Wellawaya;
South	:	Rathnapura - Batticaloe main road from Wellawaya to the district boundry of Moneragala and Badulla
		districts;

West : District boundary of Moneragala and Badulla districts.

# Schedule Mo<sub>21</sub>

Low lands, marshes, barren or muddy lands situated in the Pradeshiya Sabha limits of Badalkumbura, Wellawaya and Buththala and the Divisional Secretary's Division of Badalkumbura, Wellawaya and Buththala in Moneragala District of Uva Province and bounded as follows :

North : District boundry to Badulla and Monergala districts ;
East : Road from the district boundary of Badulla and Monergala districts to Pelawaththa via Ranugale Horabokka (up to Rathnapura - Batticaloe main road) ;

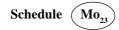
I කොටස : (I) ජෛදය - ශී ලංකා පුජාතාන්තික සමාජවාදී ජනරජයේ අතිවිශෙෂ ගැසට් පතුය - 2014.08.29 7A PART I : Sec. (I) - GAZETTE EXTRAORDINARY OF THE DEMOCRATIC SOCIALIST REPUBLIC OF SRI LANKA - 29.08.2014

South : Rathnapura - Batticaloe main road from Pelawaththa to Wellawaya via Warunagama ;
West : Wellawaya - Ella main road from Wellawaya to the district boundary of Moneragala and Badulla districts

Schedule Mo,

Low lands, marshes, barren or muddy lands situated in the Pradeshiya Sabha limits of Badalkumbura and Buththala and the Divisional Secretary's Divisions of Badalkumbura and Buththala in Moneragala District of Uva Province and bounded as follows :

- North : District boundary of Moneragala and Badulla districts and Passara Moneragala main road from the district boundary of Moneragala and Badulla districts to Badalkumbura ;
- East : Road from Badalkumbura to Buththala via Kalagahakiula, Muthukeliyaya ;
- South : Rathnapura Batticaloa main road from Buththala to Pelawaththa ;
- West : Road from Pelawaththa to the district boundary of Moneragala and Badulla districts via Horabokka, Ranugalla



Low lands, marshes, barren or muddy lands situated in the Pradeshiya Sabha limits of Badalkumbura, Moneragala and Buththala and the Divisional Secretary's Divisions of Badalkumbura, Moneragala and Buththala in Moneragala District of Uva Province and bounded as follows :

North : Passara - Moneragala main road from Badalkumbura to Nakkala ;
 East : Passara - Moneragala main road from Nakkala to Muppane and Rathnapura - Batticaloa main road from Muppane to Kuda Oya bridge ;
 South : Rathnapura - Batticaloa main road from Kuda Oya bridge to Buththala ;
 West : Road from Buththala to Badalkumbura via Muthukeliyawa, Kalagahakiula.

# Schedule (Mo<sub>24</sub>

Low lands, marshes, barren or muddy lands situated in the Pradeshiya Sabha limits of Moneragala, Siyambalanduwa and Madulla and the Divisional Secretary's Divisions of Moneragala, Siyambalanduwa and Madulla in Moneragala District of Uva Province and bounded as follows :

- North:Rathnapura Batticaloa main road from Ellekona to Kondayana via Indigas ella ;East:Road from Kondayana to Waththegama via Guruhela, Willa Oya ;South:Road from Waththegama to Kaudawa via Ethimole Wewa ;
- West : Road from Kaudawa to Moneragala (to Rathnapura Batticaloe main road) and Rathnapura Batticaloe main road from Moneragala to Ellekona.



Low lands, marshes, barren or muddy lands situated in the Pradeshiya Sabha limits of Siyambalanduwa and the Divisional Secretary's Division of Siyambalanduwa in Moneragala District of Uva Province and bounded as follows :

North : Rathnapura - Batticaloa main road from Kondayana to the provincial boundary of Uva and Eastern province via Mahakalugolla ;
East : Provincial boundary of Uva and Eastern provinces ;
South : Henda Oya and Kuda Oya ;
West : Road from Kuda Oya to Kodayana via Guruhela

8A I කොටස : (I) ජෛදය - ශී ලංකා පුජාතාන්තික සමාජවාදී ජනරජයේ අතිවිශෙෂ ගැසට් පතුය - 2014.08.29 PART I : Sec. (I) - GAZETTE EXTRAORDINARY OF THE DEMOCRATIC SOCIALIST REPUBLIC OF SRI LANKA - 29.08.2014

#### Schedule (Mo<sub>26</sub>)

Low lands, marshes, barren or muddy lands situated in the Pradeshiya Sabha limits of Siyambalanduwa and the Divisional Secretary's Division of Siyambalanduwa in Moneragala District of Uva Province and bounded as follows :

North:Kuda Oya and Henda Oya ;East:Provincial boundary of Uva and Eastern provinces ;South:Road from Wila Oya, Mookalanyaya to Galketi Ara ;West:Road from Galketi Ara to Kada Oya via Wila Oya.

#### Schedule Mo<sub>27</sub>

Low lands, marshes, barren or muddy lands situated in the Pradeshiya Sabha limits of Wellawaya and the Divisional Secretary's Division of Wellawaya in Moneragala District of Uva Province and bounded as follows :

North	:	District boundary of Moneragala - Badulla districts and Rathnapura - Batticaloa main road from the
		district boundary of Moneragala - Badulla districts to Wellawaya;
East	:	Hambanthota - Wellawaya main road from Wellawaya to Weherayaya via Buduruwagala ;
South	:	Road from Weherayaya to the district boundary of Moneragala - Badulla districts ;
West	:	District boundary of Moneragala - Badulla districts.

### Schedule Mo<sub>28</sub>

Low lands, marshes, barren or muddy lands situated in the Pradeshiya Sabha limits of Wellawaya and Buththala and the Divisional Secretary's Divisions of Wellawaya and Buththala in Moneragala District of Uva Province and bounded as follows :

North	:	Rathnapura - Batticaloa main road from Wellawaya to Kuda Oya bridge via Udawela;
East	:	Kuda Oya ;
South	:	Road from Demodara (from bridge over Menik ganga) to Thelulla via Mahayaya;
West	:	Hambanthota - Wellawaya main road from Thelulla to Wellawaya via Weherayaya, Nugayaya

# Schedule Mo<sub>29</sub>

Low lands, marshes, barren or muddy lands situated in the Pradeshiya Sabha limits of Buththala and the Divisional Secretary's Division of Buththala in Moneragala District of Uva Province and bounded as follows :

North	:	Rathnapura - Batticaloa main road from Udawela Kuda Oya bridge to Buththala;
East	:	Road from Buththala to Gonagagaragama via Koonketiya, Gonagag Ara;
South	:	Road from Gonaganaragama to Demodara bridge;
West	:	Kuda Oya.

### Schedule Mo<sub>30</sub>

Low lands, marshes, barren or muddy lands situated in the Pradeshiya Sabha limits of Moneragala and Buththala and the Divisional Secretary's Divisions of Moneragala, and Buththala in Moneragala District of Uva Province and bounded as follows :

North	:	Rathnapura - Batticaloa main road from Buththala to Andara Mandiya (to Kuda Oya Bridge) via
		Mahagodayaya ;
East	:	Kumbukkan Oya ;
South	:	Bindunkada Ara and boundry of the Yala National Park ;
West	:	Road from Gonagang Ara to Buththala via Medagama

#### Schedule (Mo<sub>31</sub>)

Low lands, marshes, barren or muddy lands situated in the Pradeshiya Sabha limits of Moneragala and Buththala and the Divisional Secretary's Divisions of Moneragala and Buththala in Moneragala District of Uva Province and bounded as follows :

- North : Rathnapura Batticaloa main road from Andara Mandiya (from Kuda Oya bridge) to Hulandawa bridge (to Viharamulla) via Muppane ;
- East : Kulandawa Oya ;
- South : Kumbukkan Oya;
- West : Hulandawa Oya.



Low lands, marshes, barren or muddy lands situated in the Pradeshiya Sabha limits of Siyambalanduwa and Moneragala and the Divisional Secretary's Division of Siyambalanduwa and Moneragala in Moneragala District of Uva Province and bounded as follows :

- North : Rathnapura Batticaloa main road from Hulandawa Oya bridge (from Vihalamulla) to Moneragala, road from Moneragala to Mukalanyaya via Kudawa, Ethimale and Wila Oya ;
- East : Provincial boundary of Uva Eastern provinces ;
- South : Kumbukkan Oya;
- West : Hulandawa Oya.



Low lands, marshes, barren or muddy lands situated in the Pradeshiya Sabha limits of Buththala and Katharagama and the Divisional Secretary's Division of Buththala and Katharagama in Moneragala District of Uva Province and bounded as follows :

- North : Northern boundary of the Yala National Park ;
- East : Kumbukkan Oya and the provincial boundary of Uva Southern Provinces ;
- South : Provincial boundary of Uva Southern provinces and boundary of the Yala National Park ;
- West : Boundary of the Yala National Park.

Schedule (Mo<sub>34</sub>

Low lands, marshes, barren or muddy lands situated in the Pradeshiya Sabha limits of Katharagama and the Divisional Secretary's Division of Katharagama in Moneragala District of Uva Province and bounded as follows :

- North : Menik Ganga ;
  East : Provincial boundary of Uva Southern provinces ;
  South : Southern boundary of Katharagama sanctuary ;
- West : Boundary of Katharagama Sanctuary.

Schedule (Mo<sub>35</sub>

Low lands, marshes, barren or muddy lands situated in the Pradeshiya Sabha limits of Katharagama and the Divisional Secretary's Division of Katharagama in Moneragala District of Uva Province and bounded as follows :

- North : Menik ganga and boundary of Katharagama sancturary ;
- East : Provincial boundary of Uva Southern provinces ;
- South : Provincial boundary of Uva Southern provinces ;
- West : Road from the provincial boundary of Uva Southern provinces to Katharagama

9— PG 2155

10A I කොටස : (I) ජෙදය - ශී ලංකා පුජාතාන්තික සමාජවාදී ජනරජයේ අතිවිශෙෂ ගැසට් පතුය - 2014.08.29 Part I : Sec. (I) - GAZETTE EXTRAORDINARY OF THE DEMOCRATIC SOCIALIST REPUBLIC OF SRI LANKA - 29.08.2014

# Schedule Mo<sub>36</sub>

Low lands, marshes, barren or muddy lands situated in the Pradeshiya Sabha limits of Katharagama and the Divisional Secretary's Division of Katharagama in Moneragala District of Uva Province and bounded as follows :

- North : Boundary of the Yala National Park ;
- East : Boundary of the Yala National Park and Menik ganga ;
- South : Menik ganga;
- West : Menik ganga.

Low lands, marshes, barren or muddy lands situated in the Pradeshiya Sabha limits of Wellawaya and Buththala and the Divisional Secretary's Divisions of Wellawaya and Buththala in Moneragala District of Uva Province and bounded as follows :

North	:	Road from Thelulla to Gonaganaragama via Mahayaya, Demodara;
East	:	Menik ganga ;
South	:	Boundary of the Lunugamwehera National Park ;
West	:	Kirindi Oya and Hambanthota - Wellawaya main road from Kuda Oya bridge to Thelulla.

### Schedule Mo<sub>38</sub>

Low lands, marshes, barren or muddy lands situated in the Pradeshiya Sabha limits of Wellawaya, Katharagama, Thanamalwila and Buththala and the Divisional Secretary's Divisions of Wellayaya, Katharagama, Thanamalwila and Buththala in Moneragala District of Uva Province and bounded as follows :

North	:	Boundary of the Lunugamwehera National Park;
East	:	Boundary of the Lunugamwehera Nationa Park ;
South	:	Boundary of the Lunugamwehera National Park and the provincial boundary of Uva and Southern
		provinces;
West	:	Boundary of the Lunugamwehera National Park

#### Schedule (Mo<sub>39</sub>)

Low lands, marshes, barren or muddy lands situated in the Pradeshiya Sabha limits of Katharagama and the Divisional Secretary's Division of Katharagama in Moneragala District of Uva Province and bounded as follows :

- North : Boundary of the Lunugamwehera National Park and Menik ganga ;
  East : Road from Menik ganga bridge to the provincial boundary of Uva Southern provinces ;
  South : Provincial boundary of Uva Southern provinces ;
- West : Boundary of the Lunugamwehera National Park.

# Schedule Mo<sub>40</sub>

Low lands, marshes, barren or muddy lands situated in the Pradeshiya Sabha limits of Wellawaya and the Divisional Secretary's Division of Wellawaya in Moneragala District of Uva Province and bounded as follows :

- North : Road from the district boundary of Moneragala Badulla districts to Veherayaya via Siripuragama ;
   East : Hambanthota Wellawaya main road from Veherayaya to Kuda Oya bridge via Thelulla Kolaniya ;
   South : Kuda Oya ;
- West : Kuda Oya, Navu Ara and the district boundary of Moneragala Badulla districts.

### Schedule (Mo<sub>41</sub>)

Low lands, marshes, barren or muddy lands situated in the Pradeshiya Sabha limits of Wellawaya and Thanamalwila and the Divisional Secretary's Divisions of Wellawaya and Thanamalwila in Moneragala District of Uva Province and bounded as follows :

North : Navu Ara and Kuda Oya ;

East : Kirindi Oya;

South : Provincial boundary of Uva - Southern Provinces ;

West : Mahagala wewa, the river (Oya) from Mahagala wewa to Suriya Ara, road from Suriya Ara to Usgala, road from Usgala to Thalgasdigane via Gonagala and road from Thalgasdigane to the district boundary of Moneragala - Badulla districts

Schedule (Mo<sub>42</sub>

Low lands, marshes, barren or muddy lands situated in the Pradeshiya Sabha limits of Thanamalwila and the Divisional Secretary's Division of Thanamalwila in Moneragala District of Uva Province and bounded as follows :

- North : Provincial boundary of Uva Sabaragamuwa provinces and the district boundary of Moneragala -Badulla districts ;
- East : District boundary of Moneragala Badulla districts ;
- South : Road from the district boundary of Moneragala Badulla districts to Thalgahadigane and road from Thalgahadigane to Hambegamuwa bridge ;
- West : Road from Hambegamuwa bridge to Weli Oya bridge (to the provincial boundary of Uva Sabaragamuwa provinces) via Aluthwewa.



Low lands, marshes, barren or muddy lands situated in the Pradeshiya Sabha limits of Thanamalwila and the Divisional Secretary's Division of Thanamalwila in Moneragala District of Uva Province and bounded as follows :

- North : Provincial boundary of Uva Sabaragamuwa provinces and road from Weli Oya bridge to Kotawehera ;
- East : Road from Kotawehera to Hambegamuwa bridge ;
- South : Mau Ara from Hambegamuwa bridge to Udawalawa National Park and Udawalawa National Park from Mau Ara to the provincial boundary of Uva Sabaragamuwa provinces ;
- West : Provincial boundary of Uva Sabaragamuwa provinces.



Low lands, marshes, barren or muddy lands situated in the Pradeshiya Sabha limits of Thanamalwila and the Divisional Secretary's Division of Thanamalwila in Moneragala District of Uva Province and bounded as follows :

- North : Road from Hambegamuwa bridge to Thalgahadigane ;
- East : Road from Thalgahadigane to Usgala;
- South : Road from Usgala to Indunilpura ;
- West : Boundary of Udawalawa National Park from Indunilpura to Mau Ara and Mau Ara.

12A I කොටස : (I) ජෛදය - ශී ලංකා පුජාතාන්තික සමාජවාදී ජනරජයේ අතිවිශෙෂ ගැසට් පතුය - 2014.08.29 Part I : Sec. (I) - GAZETTE EXTRAORDINARY OF THE DEMOCRATIC SOCIALIST REPUBLIC OF SRI LANKA - 29.08.2014

### Schedule (Mo<sub>45</sub>)

Low lands, marshes, barren or muddy lands situated in the Pradeshiya Sabha limits of Thanamalwila and the Divisional Secretary's Division of Sewanagala and Thanamalwila in Moneragala District of Uva Province and bounded as follows :

- North : Boundary of Udawalawa National Park;
- East : Boundary of Udawalawa National Park ;
- South : Boundary of Udawalawa National Park ;
- West : Provincial boundary of Uva Sabaragamuwa provinces.

#### Schedule (Mo<sub>46</sub>)

Low lands, marshes, barren or muddy lands situated in the Pradeshiya Sabha limits of Thanamalwila and the Divisional Secretary's Division of Sevanagala in Moneragala District of Uva Province and bounded as follows :

North	:	Boundary of Udawalawa National Park;
East	:	Road from the boundary of Udawalawa Park to Danduma junction via Daluketigala;
South	:	Road from Danduma junction to the provincial boundary of Uva - Southern provinces and the provincial
		boundary of Uva - Sabaragamuwa provinces ;
West	:	Provincial boundary of Uva - Sabaragamuwa provinces.

### Schedule Mo<sub>47</sub>

Low lands, marshes, barren or muddy lands situated in the Pradeshiya Sabha limits of Thanamalwila and the Divisional Secretary's Division of Sevanagala in Moneragala District of Uva Province and bounded as follows :

North : Boundary of Udawalawa National Park ;
East : Road from boundary of Udawala National Park to Demetapelessa junction ;
South : Road from Dematapelessa junction to Danduma junction ;
West : Road from Danduma junction to the boundary of Udawalawa National Park via Daluketitgala

### Schedule Mo<sub>48</sub>

Low lands, marshes, barren or muddy lands situated in the Pradeshiya Sabha limits of Thanamalwila and the Divisional Secretary's Division of Sewanagala in Moneragala District of Uva Province and bounded as follows :

North	:	Road from Danduma junction to Dematapelassa junction;
East	:	Road from Dematapelessav junction to the provincial boundary of Uva - Sabaragamuwa provinces via
		the bunt of Kiri Ibbanwewa;
South	:	Provincial boundary of Uva - Southern provinces ;
West	:	Provincial boundary of Uva - Sabaragamuwa provinces.

# Schedule Mo<sub>49</sub>

Low lands, marshes, barren or muddy lands situated in the Pradeshiya Sabha limits of Thanamalwila and the Divisional Secretary's Division of Sewanagala and Thanamalwila in Moneragala District of Uva Province and bounded as follows :

North	:	Boundary of Udawalawa National Park and road from Indunil pura to Suriya ara via Rohanapura;
East	:	Oya from Suriya Ara to Mahagala Wewa, Mahagala Wewa and the provincial boundary of

- Uva Southern provinces ;
- South : Provincial boundary of Uva Southern provinces ;
- West : Road from the provincial boundary of Uva Southern provinces to the boundary of Udawalawa National Park via the bunt of Kiri Ibban Wewa.

09-460/1

#### SRI LANKA LAND RECLAMATION AND DEVELOPMENT CORPORATION ACT, NO. 15 OF 1968 AS AMENDED BY SRI LANKA LAND RECLAMATION AND DEVELOPMENT CORPORATION (AMENDED) ACT, NO. 35 OF 2006 AND ACT, NO. 52 OF 1982 AND ACT, NO. 27 OF 1976

#### Order under Section 2(b)1

BY virtue of the powers vested on me in terms of Section 2(b)1 of the Sri Laka Land Reclamation and Development Corporation Act, No. 15 of 1968 as amended by Sri Lanka Land Reclamation and Development Corporation (Amended) Act, No. 35 of 2006 and Act, No. 52 of 1982 and Act, No. 27 of 1976, I, Mahinda Rajapaksa, Minister of Defence and Urban Development through this Order determined and declare, with the concurrence of the subject Minister of Land that, areas described in Schedule  $B_1-B_{41}$  situated in Badulla district of the Uva Province to be an area of low lands, marshes, barren or muddy lands for the purpose of this Act. Below mentioned terms and conditions prescribed by the Sri Lanka Land Reclamation and Development Corporation have to be adhered to in carrying out any activity in this area.

MAHINDA RAJAPAKSA, Minister of Defence and Urban Development.

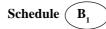
Ministry of Defence and Urban Development, No. 15/5, Baladaksha Mawatha, Colombo 03, 21st August 2014.

#### TERMS AND CONDITIONS

- 1. The written approval of the Sri Lanka Land Reclamation and Development Corporation shall be obtained for filling or developing a portion of land located within any of these declared areas through a request made, using an application issued by the Corporation for that purpose.
- 2. The approval would be granted in terms of the Terms and Conditions recommended by the Planning Committee comprising the officers of the Urban Development Authority, Central Environment Authority, Department of Agrarian Services and following officers of the Sri Lanka Land Reclamation and Development Corporation ; Chief Executive Officer/General Manager, Additional General Manager, Deputy General Manager (Special Projects), Deputy General Manager (Land/Marketing), Deputy General Manager (Research and Designs), Deputy General Manager (Drainage and Reclamation) and Chief Legal Officer, (An Officer of the respective Local Authority, of which the land located, will be called where necessary)
- 3. Accordingly in case where such approval is granted under any terms and conditions made by the Sri Lanka Land Reclamation and Development Corporation, every individual who defaults to adhere such terms and conditions could be convicted guilty under the provisons of this Corporation Act.
- 4. In case where the land proposed for development is a paddy land, the approval to be sought in terms of the formal plans and recommendation issued by the Sri Lanka Land Reclamation and Development Corpoation upon the request of the Commissioner of Agrarian Services.
- 5. In case where the land propsed for development is not a paddy land, the Local Authority concerned shall confirm whether the recommendation issued by the Sri Lanka Land Reclamation and Development Corporation to be obtained for any sort of development activity related to land reclamation made within this declared area, prior to grant approval.
- 6. The recommendation of the other institutions concerned to be obtained for the respective development purpose of the land proposed for development.

- 14A I කොටස : (I) ජෙදය ශී ලංකා පුජාතාන්තික සමාජවාදී ජනරජයේ අතිවිශෙෂ ගැසට් පතුය 2014.08.29 Part I : Sec. (I) - GAZETTE EXTRAORDINARY OF THE DEMOCRATIC SOCIALIST REPUBLIC OF SRI LANKA - 29.08.2014
  - 7. Any individual authorized for the activities stipulated in the Act by the Chief Executive Officer of the Sri Lanka Land Reclamation and Development Corporation, shall have the power to access the declared area and anyone who disturbs such access could be convicted guilty under the provisions of the Sri Lanka Land Reclamation and Development Corporation Act.
  - 8. Every individual who does not adhere to the terms and conditions published through this Gazette Notification, is guilty under the Sri Lanka Land Reclamation and Development Corporation Act.
  - 9. The terms and conditions presently imposed and the terms and conditions that will be imposed in this connection in the future shall be adhere to.

#### UVA PROVINCE-BADULLA DISTRICT



Low lands, marshes, barren or muddy lands situated in the Pradeshiya Sabha limits of Mahiyanganaya and the Divisional Secretary's Division of Mahiyanganaya in Badulla District of Uva Province and bounded as follows :

North : Provincial boundary of Uva and Central provinces and provincial boundary Uva and Eastern provinces;

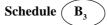
East : District boundary of Ampara and Badulla districts ;

- South : AB<sub>44</sub> road from Wewamedagama to Ulhitiya;
- West : Road from Ulhitiya to Hembarawa and (Belaganwewa).

Schedule ( B,

Low lands, marshes, barren or muddy lands situated in the Pradeshiya Sabha limits of Mahiyanganaya and the Divisional Secretary's Division of Mahiyanganaya in Badulla District of Uva Province and bounded as follows :

North : District boundary of Ampara and Badulla districts and AB<sub>44</sub> road from Wewa Medagama to Ulhitiya;
 East : B<sub>497</sub> road from Pahala Rathkinda Girandoowa;
 South : B<sub>497</sub> road from Girandoowa to Galporuyaya and B<sub>498</sub> road from Galporuyaya to Giranduru Kotte;
 West : AB<sub>44</sub> road from Girandurukotte to Ulhitiya



Low lands, marshes, barren or muddy lands situated in the Pradeshiya Sabha limits of Mahiyanganaya and the Divisional Secretary's Division of Bibile and Mahiyanganaya in Badulla District of Uva Province and bounded as follows :

North	:	Road from Ulhitiya to Hembarawa;
East	:	$AB_{44}$ road from Ulhitiya to Girandurukotte ;
South	:	Road from Girandurukotte to Bathalayaya and road from Bathalayaya to Viranegama;
West	:	Road from Viranegama to Hembarawa.

#### Schedule B<sub>4</sub>

Low lands, marshes, barren or muddy lands situated in the Pradeshiya Sabha limits of Mahiyanganaya and the Divisional Secretary's Division of Mahiyanganaya in Badulla District of Uva Province and bounded as follows :

North : Road from Hembarawa to Perakanaththa ;
East : Road from Hembarawa to Bathalayaya and AB44 road from Bathalayaya to Mahiyanganaya ;
South : AA<sub>26</sub> road from Mahiyanganaya to Gangeyaya ;
West : Provincial boundary of Central and Uva provinces.

I කොටස : (I) ජෛදය - ශී ලංකා පුජාතාන්තික සමාජවාදී ජනරජයේ අතිවිශෙෂ ගැසට් පතුය - 2014.08.29 15A PART I : Sec. (I) - GAZETTE EXTRAORDINARY OF THE DEMOCRATIC SOCIALIST REPUBLIC OF SRI LANKA - 29.08.2014



Low lands, marshes, barren or muddy lands situated in the Pradeshiya Sabha limits of Mahiyanganaya and Rideegama and the Divisional Secretary's Division of Mahiyanganaya and Rideegama in Badulla District of Uva Province and bounded as follows :

- North :  $AB_{44}$  road from Millattewa to Bathalayaya and  $B_{498}$  road from Millattewa to Galporuyaya;
- East :  $B_{497}$  road from Galporuyaya to Orubandiwewa and  $AA_{26}$  road from Orubandiwewa to Sangabopura ;

South : AA<sub>26</sub> road from Sangabopura to Mahiyanganaya ;

West :  $AB_{44}$  road from Mahiyanganaya to Bathalayaya.



Low lands, marshes, barren or muddy lands situated in the Pradeshiya Sabha limits of Mahiyanganaya and Rideemaliyedda and the Divisional Secretary's Divisions of Mahiyanganaya and Rideemaliyedda in Badulla District of Uva Province and bounded as follows :

North : Provincial boundary of Eastern and Uva provinces ;
 East : Road from the provincial boundary of Eastern and Uva provinces to Dambana via Weerapokuna ;
 South : AA<sub>26</sub> road from Dambana to Orubendiwewa ;
 West : Road from Orubendiwewa to Pahala Rathkinda via Galporuyaya.

Low lands, marshes, barren or muddy lands situated in the Pradeshiya Sabha limits of Mahiyanganaya and the Divisional Secretary's Division of Mahiyanganaya in Badulla District of Uva Province and bounded as follows :

- North : Provincial boundary of Eastern and Uva provinces ;
- East : Provincial boundary of Eastern and Uva provinces ;
- South : A<sub>26</sub> (Kandy Padiyathalawa) road from Maduruoya to Dambana ;
- West : Road from Dambana to the provincial boundary of Eastern and Uva provinces via Weerapokuna.

# Schedule B<sub>8</sub>

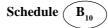
Low lands, marshes, barren or muddy lands situated in the Pradeshiya Sabha limits of Mahiyanganaya and Rideemaliyedda and the Divisional Secretary's Division of Mahiyanganaya and Rideemaliyedda in Badulla District of Uva Province and bounded as follows :

North	:	AA <sub>26</sub> road from Maduruoya to Beligalla;		
East	:	rovincial boundary of Eastern and Uva provinces and A5 (Peradeniya - Badulla - Chenkaladi) road		
		from Aralupitiya to Ekiriyankumbura ;		
South	:	Road from Ekiriyankumbura to Dehigama and road from Dehigama to Kudalunuka;		
West	:	Ulhitiya Oya.		

Low lands, marshes, barren or muddy lands situated in the Pradeshiya Sabha limits of Rideemaliyedda and the Divisional Secretary's Division of Rideemaliyedda in Badulla District of Uva Province and bounded as follows :

North : Provincial boundary of Eastern and Uva provinces;
East : District boundary of Ampara and Badulla districts;
South : District boundary of Badulla and Monaragala districts;
West : A<sub>s</sub> (Peradeniya - Badulla - Chenkaladi) road from Aralupitiya to Dankumbura.

16A I කොටස : (I) ජෛදය - ශ්‍රී ලංකා ප්රාතාන්තික සමාජවාදී ජනරජයේ අතිවිශෙෂ ගැසට් පත්ය - 2014.08.29 PART I : SEC. (I) - GAZETTE EXTRAORDINARY OF THE DEMOCRATIC SOCIALIST REPUBLIC OF SRI LANKA - 29.08.2014



Low lands, marshes, barren or muddy lands situated in the Pradeshiya Sabha limits of Mahiyanganaya and Rideemaliyedda and the Divisional Secretary's Divisions of Mahiyanganaya and Rideemaliyedda in Badulla District of Uva Province and bounded as follows :

North	:	AA <sub>26</sub> road from Beligalla to Orubendawela;
East	:	Ulhitiya Oya ;
South	:	Road from Kudalunuka to Katugolla via Dambagolla;
West	:	Road from Katugolla to Orubendawela.
		-



Low lands, marshes, barren or muddy lands situated in the Pradeshiya Sabha limits of Mahiyanganaya and Rideemaliyedda and the Divisional Secretary's Divisions of Mahiyanganaya and Rideemaliyedda in Badulla District of Uva Province and bounded as follows :

North	:	AA <sub>26</sub> road from Orubendawela to Mahiyanganaya;
East	:	Road from Orubendawela to Dambagolla;
South	:	Road from Dambangolla to Uraniya and B <sub>808</sub> road from Uraniya to Mediyaya;
West	:	B <sub>808</sub> road from Mediyaya to Mahiyanganaya



Low lands, marshes, barren or muddy lands situated in the Pradeshiya Sabha limits of Mahiyanganaya and Rideemaliyedda and the Divisional Secretary's Divisions of Mahiyanganaya and Rideemaliyedda in Badulla District of Uva Province and bounded as follows :

North	:	Road from Dehigama to Dambagolla;
East	:	Road from Dehigama to Peliyagoda;
South	:	Road from Pethiyagoda to Rideemaliyedda South ;
West	:	$\mathbf{B}_{_{808}}$ road from Rideemaliyedda south to Rideemaliyedda North

### Schedule B<sub>13</sub>

Low lands, marshes, barren or muddy lands situated in the Pradeshiya Sabha limits of Rideemaliyedda and the Divisional Secretary's Division of Rideemaliyedda in Badulla District of Uva Province and bounded as follows :

North	:	Road from Dehigama to Ekiriyankumbura and A5 (Peradeniya-Badulla-Chenkaladi);
East	:	District boundary of Badulla and Monaragala districts ;
South	:	District boundary of Badulla and Monaragala districts ;
West	:	B <sub>sos</sub> main road from Metihakka to Rideemaliyedda South and road from Rideemaliyedda South to
		Dehigama.

Schedule  $(B_{14}$ 

Low lands, marshes, barren or muddy lands situated in the Pradeshiya Sabha limits of Mahiyanganaya, Rideemaliyedda and Kandeketiya and the Divisional Secretary's Divisions of Mahiyanganaya, Rideemaliyedda and Kandeketiya in Badulla District of Uva Province and bounded as follows :

North	:	AA <sub>26</sub> road from Mahiyanganaya to Weragama ;
East	:	Road from Mahiyanganya to Endawulpotha and $B_{49}$ road from Endawulpotha to Moragala;
South	:	Road from Moragala to Bandara Ketiyagama ;
West	:	District boundary of Badulla and Kandy districts.



Low lands, marshes, barren or muddy lands situated in the Pradeshiya Sabha limits of Passara, Lunugala, Rideemaliyedda and Meegahakiula and the Divisional Secretary's Divisions of Passara, Lunugala, Rideemaliyedda and Meegahakiula in Badulla District of Uva Province and bounded as follows :

- :  $B_{49}$  road from Endawulpotha to Moragala,  $B_{808}$  road from Endaulpotha to Metihakka and  $B_{808}$  road North from Moragolla to Galgodeyaya;
- District boundary of Badulla and Monaragala districts and As (Peradeniya Badulla Chenkaladi) road East from Tayanagama to Aththanagalla;
- South : Road from Aththanagalla to Madugasthalawa;
- West Road from Madugasthalawa to Meegahakiula and B<sub>809</sub> road from Meegahakula to Moragala.

Low lands, marshes, barren or muddy lands situated in the Pradeshiya Sabha limits of Kandeketiya, Meegahakula and Rideemaliyedda and the Divisional Secretary's Divisions of Kandeketiya, Meegahakula and Rideemaliyedda in Badulla District of Uva Province and bounded as follows :

North B<sub>801</sub> road from Dambagahapitiya to Buddankotte ;  $B_{809}^{aa}$  road form Dambagahapitiya to Kirigalalanda ; East Road from Kirigalalanda to Aggalulpotha; South :  $B_{801}$  road from Aggalaulpotha to Buddankotte. West

Low lands, marshes, barren or muddy lands situated in the Pradeshiya Sabha limits of Uva Paranagama and the Divisional Secretary's Division of Uva Paranagama in Badulla District of Uva Province and bounded as follows :

North : District boundary of Badulla and Nuwara Eliya districts and Dawagolla Oya;

East : Daugolla Oya;

- South : A<sub>5</sub> (Peradeniya Badulla Chenkaladi) road from Pallegama to Welimada and B<sub>471</sub> and from Welimada to Pannalagama;
- :  $B_{471}$  road from Pannalagama to Udupussellawa. West

Low lands, marshes, barren or muddy lands situated in the Pradeshiya Sabha limits of Hali-Ela and the Divisional Secretary's Division of Hali-Ela in Badulla District of Uva Province and bounded as follows :

- North : Daugolla Oya and road from Kosgolla to Dambagolla;
- Road from Kosgolla to Hali-Ela; East
- A<sub>c</sub> (Peradeniya Badulla Chenkaladi) road from Hali Ela to Pallegama; South
- Daugolla Oya. West :

Schedule **B**<sub>170</sub>

Low lands, marshes, barren or muddy lands situated in the Pradeshiya Sabha limits of Kandakeiya, Soranathota, Hali Ella and Badulla and the Divisional Secretary's Divisions of Kandaketiya, Soranathota, Hali Ela and Badulla in Badulla District of Uva Province and bounded as follows :

Road from Pussakanda to Pallewela and road from Pussakand to Wewathenna; North Road from Wewathenna to Gurupura and  $B_{801}$  road from Gurupura to Badulla ; East A<sub>s</sub> (Peradeniya - Badulla - Chenkaladi) road from Badulla to Hali Ela and road from Hali Ela to Ketawala; South :

West : Road from Ketawala to Kiruwnupotha and road from Kirwanupotha to Pallewela.

10- PG 2155

#### Schedule B<sub>17d</sub>

Low lands, marshes, barren or muddy lands situated in the Pradeshiya Sabha limits of Kandeketiya and the Divisional Secretary's Division of Kandeketiya in Badulla districts of Uva province and bounded as follows :

- North : Road from Mahakele to the provincial boundary of Uva and Central Province ;
- East : Road from Mahakele to Vasaanagama via Pussakanda ;
- South : Road from Vasanagama to Dambagolla and the provincial boundary of Uva and Central provinces ;
- West : Provincial boundary of Uva and Central provinces.

#### Schedule B<sub>17e</sub>

Low lands, marshes, barren or muddy lands situated in the Pradeshiya Sabha limits of Kandeketiya and Meegahakula and the Divisional Secretary's Divisions of Kandeketiya and Meegahakula in Badulla District of Uva Province and bounded as follows :

North	:	A road from Buddankotte to Kahagolla Arawa ;
East	:	B <sub>801</sub> road from Buddankotte to Aggalaulpotha ;
South	:	Road from Aggalaulpotha to Thaldena and Badulu Oya;
West	:	Badulu Oya.

#### Schedule B<sub>17f</sub>

Low lands, marshes, barren or muddy lands situated in the Pradeshiya Sabha limits of Kandeketiya, Soranathota and Meegahakula and the Divisional Secretary's Divisions of Kandeketiya Soranathota and Meegahakula in Badulla District of Uva Province and bounded as follows :

North	:	Road from Mahakele to Pussakand and Badulu Oya;
East	:	Badulu Oya and $B_{801}$ road from Thaldena to Pussellawa ;
South	:	Road from Pussellawa to Gurupura and road from Gurupura to Idamegama;
West	:	Road from Idamegama to Pussakanda.

#### Schedule B<sub>18</sub>

Low lands, marshes, barren or muddy lands situated in the Pradeshiya Sabha limits of Meegahakula, Soranatota, Passara and Badulla and the Divisional Secretary's Divisions of Meegahakula, Soranatota, Passara and Badulla in Badulla District of Uva Province and bounded as follows :

North	:	Road from Polgahathenna to Meegahakiula and $B_{_{801}}$ road from Meegahakula to Thaldena ;
East	:	Road from Polgahathenna to Thalagahagedara;
South	:	Road from Thalagahagedara to Udagama and A <sub>5</sub> (Peradeniya - Badulla - Chenkaladi) road from Udagama
		to Badulla;
Weat		P read from Padulla to Thaldana

West :  $B_{801}$  road from Badulla to Thaldena.

#### Schedule B<sub>19</sub>

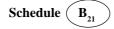
Low lands, marshes, barren or muddy lands situated in the Pradeshiya Sabha limits of Lunugala and Passara and the Divisional Secretary's Divisions of Lunugala and Passara in Badulla District of Uva Province and bounded as follows :

North	:	Road from Madulsima to Gorakalanda;
East	:	Road from Madulsima to Galgodabedda;
South	:	Road from Galgodabedda to Passara and A5 (Peradeniya - Badulla - Chenkaladi) road from Passara to
		Udagama;
West	:	Road from Udagama to Gorakalanda.

# Schedule B<sub>20</sub>

Low lands, marshes, barren or muddy lands situated in the Pradeshiya Sabha limits of Lunugala and Passara and the Divisional Secretary's Divisions of Lunugala and Passara in Badulla District of Uva Province and bounded as follows :

- North : Road from Aththanagalla to Madulsima ;
- East : A<sub>5</sub> (Peradeniya Badulla Chenkaladi) road from Aththanagalla to Millabedda ;
- South :  $A_5$  (Peradeniya Badulla Chenkaladi) road from Millabedda to Passara and  $B_{807}$  and from Passara to Medawelagama;
- West :  $B_{360}$  road from Medawelagama to Madulsima.



Low lands, marshes, barren or muddy lands situated in the Pradeshiya Sabha limits of Lunugala and Passara and the Divisional Secretary's Divisions of Lunugala and Passara in Badulla District of Uva Province and bounded as follows :

- North : District boundary of Badulla and Monaragala districts and A5 (Peradeniya Badulla Chenkaladi) road from Thanayagama to Udapanguwa ;
- East : District boundary of Badulla and Monaragala districts ;
- South : B<sub>359</sub> road from Ankada to Passara and A5 (Peradeniya Badulla Chenkaladi) road from Passara to Millabedda ;
- West : A<sub>s</sub> (Peradeniya Badulla Chenkaladi) road from Millabedda to Aththanagalla.

Low lands, marshes, barren or muddy lands situated in the Pradeshiya Sabha limits of Badulla, Hali Ela and Ella, Municipal Council limits of Badulla and the Divisional Secretary's Divisions of Badulla, Hali Ela and Ella in Badulla District of Uva Province and bounded as follows :

- North :  $A_5$  (Peradeniya Badulla Chenkaladi) road from Badulla to Dikkwelegama and  $B_{97}$  and from Badulla to Hingurugamuwa ;
- East :  $B_{07}$  road from Hingurugamuwa to Beddagama;
- South : B<sub>97</sub> road from Beddegama to Demodara and A<sub>5</sub> (Pereadeniya Badulla Chenkaladi) road from Demodara to Pattipola ;
- West :  $A_5$  (Peradeniya Badulla Chenkaladi) road from Pattipola to Dikwellegama via Hail Ela.

Low lands, marshes, barren or muddy lands situated in the Pradeshiya Sabha limits of Badulla, Hali Ela, Passara and Ella, Municipal Council Limit of Badulla and the Divisional Secretary's Divisions of Badulla, Hali Ella, Passara and Ella in Badulla District of Uva Province and bounded as follows :

- North :  $A_5$  (Peradeniya Badulla Chenkaladi) road from Badulla to Udagama and  $B_{97}$  road from Badulla to Imbulgoda ;
- East : B<sub>113</sub> road from Udagama to Bibilegama ;
- South :  $B_{113}$  road from Bibilegama to Millagama;
- West :  $B_{97}$  and from Millagama to Imbulgoda.



Low lands, marshes, barren or muddy lands situated in the Pradeshiya Sabha limits of Hali Ela, Ella and Bandarawela, Urban Council limits of Bandarawela and the Divisional Secretary's Divisions of Hali Ella, Ella and Bandarawela in Badulla District of Uva Province and bounded as follows :

- 20A I කොටස : (I) ජෛදය ශී ලංකා පුජාතාන්තික සමාජවාදී ජනරජයේ අතිවිශෙෂ ගැසට් පතුය 2014.08.29 PART I : Sec. (I) - GAZETTE EXTRAORDINARY OF THE DEMOCRATIC SOCIALIST REPUBLIC OF SRI LANKA - 29.08.2014
  - North :  $A_5$  (Peradeniya Badulla Chenkaladi) road from Hali Ella to Ettampitiya and  $A_{16}$  (Beragala Hali Ella) road from Hali Ela to Uduwara;
  - East : A<sub>16</sub> (Beragala Hali Ela) road from Uduwara to Heel Oya via Demodara ;
  - South :  $A_{16}$  (Beragala Hali Ela) road from Heel Oya to Bandarawela and  $B_{805}$  road from Bandarawela to Ettalapitiya ;
  - West :  $B_{810}$  road from Ettalapitiya to Ettampitiya.



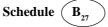
Low lands, marshes, barren or muddy lands situated in the Pradeshiya Sabha limits of Hali Ela, Welimada, Bandarawela and Haputale, Urban Council limits of Bandarawela and the Divisional Secretary's Divisions of Welimada, Hali Ela, Bandarawela and Haputale in Badulla District of Uva Province and bounded as follows :

North	:	A <sub>5</sub> (Peradeniya - Badulla - Chenkaladi) road from Pahulpola to Ettampitiya and B <sub>805</sub> road from Ettampitiya
		to Idamegama;
East	:	B <sub>805</sub> road from Idamegama to Ettampitiya ;
South	:	$B_{805}$ road from Etalapitiya to Bandarawela and $B_{801}$ road from Bandarawela to Diganath;
West	:	Road from Diganath to Pahulpola.

Schedule ( **B**<sub>26</sub>

Low lands, marshes, barren or muddy lands situated in the Pradeshiya Sabha limits of Passara and Ella and the Divisional Secretary's Divisions of Passara and Ella in Badulla District of Uva Province and bounded as follows :

North	:	B <sub>359</sub> road from Passara to Ankada, A <sub>5</sub> (Peradeniya - Badulla - Chenkaladi) road to Passara Pelgasthenna
		and B <sub>113</sub> road from Pelgasthenna to Maussagolla;
East	:	Dsitrict boudnary of Badulla and Monaragala districts ;
South	:	District boundary of Badulla and Moneragala districts, A23 (Wellawaya - Ella) road from the District
		boundary to Badulla and Moneragala districts to Pattayakumbura ;
West	:	Road from Pattiyakmbura to Maussagolla.



Low lands, marshes, barren or muddy lands situated in the Pradeshiya Sabha limits of Welimada and the Divisional Secretary's Division of Welimada in Badulla District of Uva Province and bounded as follows :

North	:	Road from Welimada to Medagedarama and $B_{_{810}}$ road from Welimada to Yalkumbura ;
East	:	${ m B}_{_{810}}$ road from Yalkumbura to Mathetila and Mahathotilla Oya ;
South	:	Mahathotilla Oya and road from Welanhinna to Boralanda ;
West	:	Main road from Boralanda to Medagedaragama.

Schedule (B<sub>28</sub>

Low lands, marshes, barren or muddy lands situated in the Pradeshiya Sabha limits of Welimada and the Divisional Secretary's Division of Welimada in Badulla District of Uva Province and bounded as follows :

North	:	A <sub>5</sub> (Peradeniya - Badulla - Chenkaladi) road from Welimada to Dimuthugama ;
East	:	Road from Welimada to Mahathenna ;
South	:	Road from Manathenna to Boralanda and B <sub>353</sub> road from Boralanda to Heelayalkumbura;
West	:	B <sub>353</sub> road form Heelayakumbura to Welimada



Low lands, marshes, barren or muddy lands situated in the Pradeshiya Sabha limits of Welimada and Uva - Paranagama and the Divisional Secretary's Divisions of Welimada and Uva - Paranagama in Badulla District of Uva Province and bounded as follows :

- North :  $B_{47}$  road from Udupussellawa to Unapana and district boundary of Nuwara Eliya and Badulla districts ;
- East :  $B_{47}$  road from Unapana to Welimadwaththa ;
- South : A<sub>5</sub> (Peradeniya Badulla Chenkaladi) road from Welimadawathatha to Silmiyapura via Welimad Dimuthugama ;
- West : A<sub>s</sub> (Peradeniya Badulla Chenkaladi) road from Silmiyapura to Goradihela.

Low lands, marshes, barren or muddy lands situated in the Pradeshiya Sabha limits of Welimada and the Divisional Secretary's Division of Welimada in Badulla District of Uva Province and bounded as follows :

 North : A5 (Peradeniya - Badulla - Chenkaladi) road from Hulankapalla to Haggala and district boundary of Nuwaraeliya and Badulla districts ;
 East : Road from Hulankapalla to Hewanakumbura ;
 South : Road from Hewanakumbura to the provincial boundary of Uva and Central provinces ;
 West : Provincil boundary of Uva and Central provinces.



Low lands, marshes, barren or muddy lands situated in the Pradeshiya Sabha limits of Welimada and the Divisional Secretary's Division of Welimada in Badulla District of Uva Province and bounded as follows :

North : A<sub>5</sub> (Peradeniya - Badulla - Chenkaladi) road from Silmiyapura to Dimuthugama and road from Silmiyapura to the provincial boundary of Uva and Central provinces ;

- East :  $B_{353}$  road from Diyamuthugama to Boralanda ;
- South : Road from Boralanda to Ohiyawaththa ;
- West : Provincial bounary of Uva and Central provinces.

Low lands, marshes, barren or muddy lands situated in the Pradeshiya Sabha limits of Welimada, Haputhale and Haldummulla, Urban Council limit of Haputale and the Divisional Secretary's Divisions of Welimada, Haputale and Haldumulla in Badulla District of Uva Province and bounded as follows :

- North : Road from Boralanda to Ohiyawaththa ;
- East :  $B_{353}$  road from Boralanda to Haputhale ;
- South : A<sub>16</sub>(Beragala Hali Ela) road from Haputale to Marangahawela ;
- West : Provincial boundary of Uva and Central provinces.



Low lands, marshes, barren or muddy lands situated in the Pradeshiya Sabha limits of Bandarawela and Haputhale, Urban Council limit of Haputale and the Divisional Secretary's Division of Bandarawela and Haputhale in Badulla District of Uva Province and bounded as follows :

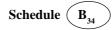
22A I කොටස : (I) ජෛදය - ශ්‍රී ලංකා ප්රාතාන්තික සමාජවාදී ජනරජයේ අතිවිශෙෂ ගැසට් පත්ය - 2014.08.29 Part I : Sec. (I) - GAZETTE EXTRAORDINARY OF THE DEMOCRATIC SOCIALIST REPUBLIC OF SRI LANKA - 29.08.2014

North : B<sub>810</sub> road from Mathetilla to Bandarawela and Mahathotilla Oya ;

East : A<sub>16</sub> (Beragala - Hali Ela) road from Bandarawela to Panketiya ;

South :  $A_{16}^{(1)}$  (Beragala - Hali Ela) road from Panketiya to Haputhale and  $B_{353}$  road from Haputhale to Velanhinna;

West : Mahathotilla Oya.



Low lands, marshes, barren or muddy lands situated in the Pradeshiya Sabha limits of Ella, Bandarawela and Haldummulla, Urban Council limit of Bandarawela and the Divisional Secretary's Divisions of Ela, Bandarawela and Haldummulla in Badulla District of Uva Province and bounded as follows :

- North :  $B_{113}$  road from Hettipola to Pattiyakumbura,  $A_{23}$  (Ella Wellawaya) road from Pattiyakumbura to Rawana Ella and  $A_{16}$  (Beragala Hali Ela) raod from Hettipola to Heel Oya. ;
- East : A<sub>23</sub> (Ella Wellawya) road from Rawana Ella to Moneragala Badulla district boundary ;
- South : District boundary of Monaragala Badulla districts, road from the district boundary of Moneragala -Badulla districts to Koslanda and B<sub>42</sub> road from Kosland to Bandarawela ;
- West : A<sub>16</sub> (Beragala Heli Ela) road from Bandarawela to Heel Oya.



Low lands, marshes, barren or muddy lands situated in the Pradeshiya Sabha limits of Haputhale, Haldummulla and Bandarawela, Urban Council limits of Haputhale and the Divisional Secretary's Divisions of Haputhale, Haldummulla and Bandarawela in Badulla District of Uva Province and bounded as follows :

North	:	$B_{42}$ road from Bandarawela to Koslanda and road from Koslanda to the district boundary of
		Monaragala - Badulla districts ;
East	:	District boundary of Moneragala - Badulla districts ;
South	:	A <sub>4</sub> (Colombo - Rathnapura - Batticaloa) road from the district boundary of Moneragala - Badulla
		districts to Beragala;
West	:	A <sub>16</sub> (Beragala - Hali Ela) road from Beragala to Bandarawela.

# Schedule B<sub>36</sub>

Low lands, marshes, barren or muddy lands situated in the Pradeshiya Sabha limits of Haldummulla and the Divisional Secretary's Division of Haldummulla in Badulla District of Uva Province and bounded as follows :

:	District boundary of Rathnapura - Badulla districts and Weli Oya;
:	Provincial boundary of Uva and Sabaragamuwa provinces and Weli Oya;
:	Provincial boundary of Uva and Sabaragamuwa provinces;
:	District boundary of Rathnapura - Badulla districts.
	: :

# Schedule B<sub>37</sub>

Low lands, marshes, barren or muddy lands situated in the Pradeshiya Sabha limits of Haldummulla and the Divisional Secretary's Division of Haldummulla in Badulla District of Uva Province and bounded as follows :

North	:	A <sub>16</sub> (Beragala - Hali Ela) road from Marangahawela to Beragala;
East	:	Diyakana Oya ;
South	:	Diyakana Oya and Weli Oya;
West	:	District boundary of Rathnapura - Badulla districts.

# Schedule B<sub>38</sub>

Low lands, marshes, barren or muddy lands situated in the Pradeshiya Sabha limits of Haldummulla and the Divisional Secretary's Division of Haldumulla in Badulla District of Uva Province and bounded as follows :

- North :  $A_4$  (Colombo Rathnapura Batticaloe) road from Beragala to Lemasthota;
- East : Lemasthota Oya ;
- South : Lemastota Oya and Diyakana Oya;
- West : Diyakana Oya.



Low lands, marshes, barren or muddy lands situated in the Pradeshiya Sabha limits of Haldummulla and the Divisional Secretary's Division of Haldummulla in Badulla District of Uva Province and bounded as follows :

- North : A<sub>4</sub> (Colombo Rathnapura Batticaloe) road from Diyaluma and Lemastota and Lemastota Oya ;
- East : Poonagala Oya and Kuda Oya ;
- South : Kuda Oya and Diyabethma Oya;
- West : District boundary of Moneragala Badulla districts, Kalkanna Oya and Lemastota Oya



Low lands, marshes, barren or muddy lands situated in the Pradeshiya Sabha limits of Haldummulla and the Divisional Secretary's Division of Haldummulla in Badulla District of Uva Province and bounded as follows :

- North : Puwakgas Oya and the district boundary of Moneragala Badulla districts ;
- East : Diyabethma Oya;
- South : Distrct boundary of Moneragala Badulla districts ;
- West : District boundary of Moneragala districts.

### Schedule **B**<sub>41</sub>

Low lands, marshes, barren or muddy lands situated in the Pradeshiya Sabha limits of Haldummulla and the Divisional Secretary's Division of Haldummulla in Badulla District of Uva Province and bounded as follows :

- North : A4 (Colombo Rathnapura Batticaloe) road from Diyaluma and Malaththawela;
- East : District boundary of Moneragala Badulla districts ;
- South : District boundary of Moneragala Badulla districts ;
- West : Kuda Oya and Poonagala Oya.

09-460/2