ශී ලංකා පුජාතාන්තික සමාජවාදී ජනරජයේ ගැසට් පතුය අති විශෙෂ

The Gazette of the Democratic Socialist Republic of Sri Lanka EXTRAORDINARY

අංක 2026/32 - 2017 ජූලි මස 06 වැනි බූහස්පතින්දා - 2017.07.06 No. 2026/32 - THURSDAY, JULY 06, 2017

(Published by Authority)

PART I : SECTION (I) — GENERAL

Government Notifications

SRI LANKA LAND RECLAMATION AND DEVELOPMENT CORPORATION ACT No. 15 OF 1968 AS AMENDED BY SRI LANKA LAND RECLAMATION AND DEVELOPMENT CORPORATION (AMENDED) ACT No. 35 OF 2006 AND ACT No. 52 OF 1982 AND ACT No. 27 OF 1976

Order under Section 2(b) 1

BY virtue of the powers vested in me in terms of Section 2(b) 1 of the Sri Lanka Land Reclamation and Development Corporation Act No. 15 of 1968 as amended by Sri Lanka Land Reclamation and Development Corporation (amended) Act No. 35 of 2006 and Act No. 52 of 1982 and Act No. 27 of 1976, I, Patali Champika Ranawaka, Minister of Megapolis and Western Development through this Order determined and declare, with the concurrence of the subject Minister of Land that, areas described in schedules, $R_1 - R_{38}$ situated in Ratnapura district of the Sabaragamuwa Province to be an area of Low Lands, Marshes, Barren or Muddy Lands for the purpose of this Act Below mentioned terms and conditions prescribed by the Sri Lanka Land Reclamation and Development Corporation have to be adhered to in carrying out any activity in this area.

PATALI CHAMPIKA RANAWAKA (M.P.), Minister of Megapolis and Western Development.

Ministry of Megapolis and Western Development, 17th & 18th Floors, Suhurupaya, Battaramulla, 28th June 2017.

TERMS AND CONDITIONS

1. The written approval of the Sri Lanka Land Reclamation and Development Corporation shall be obtained for filling or developing a portion of land located within any of these declared areas through a request made, using and application issued by the Corporation for that purpose.



IA PG 3598—107 (07/2017)

 This Gazette Extraordinary can be downloaded from www.documents.gov.lk

2A I කොටස : (I) ඡෙදය - ශී ලංකා පුජාතාන්තික සමාජවාදී ජනරජයේ අති විශෙෂ ගැසට් පතුය - 2017.07.06 PART I : SEC. (I) - GAZETTE EXTRAORDINARY OF THE DEMOCRATIC SOCIALIST REPUBLIC OF SRI LANKA 06.07.2017

2. The approval would be granted in terms of the Terms and Conditions recommended by the Planning Committee comprising the officers of the Department of Agrarian Services, Urban Development Authority, Central Environment Authority and following officers of Sri Lanka Land Reclamation and Development Corporation ; Chief Executive Officer/ General Manager, Additional General Manager, Deputy General Manager (Special Project), Deputy General Manager (Lands/Marketing), Deputy General Manager (Research and Design), Deputy General Manager (Drainage and Reclamation) Chief Legal Officer. (An Officer of the respective Local Authority, of which the land located will be called where necessary)

3. Accordingly in case where such approval is granted under any terms and conditions made by the Sri Lanka Land Reclamation and Development Corporation, every individual who defauld to adhere such terms and conditions could be convicted guilty under the provisions of the Sri Lanka land Reclamation and Development Corporation Act.

4. In case where the land proposed for development is a paddy land, the approval to be sought in terms of the formal plans and recommendations issued by the Sri Lanka Land Reclamation and Development Corporation on the request of the Commissioner General of Agrarian Services.

5. In case where the land proposed for development is not a paddy land, the Local Authority concerned shall confirm whether the recommendations issued by the Sri Lanka Land Reclamation and Development Corporation to be obtained for any sort of development activity related to land reclamation made within this declared area, prior to grant approval.

6. The recommendations of the other institutions concerned have to be obtained for the respective development purpose of the land proposed for development.

7. Any individual authorized by the Chief Executive Officer of the Sri Lanka Land Reclamation and Development Corporation for the activities stipulated in the Act, shall have the power to access the declared area and anyone who disturb such access could be convicted guilty under the provisions of the Sri Lanka Land Reclarmation and Development Corporation Act.

8. Every individual who does not adhere to the terms and conditions published through this *Gazette* Notification shall be guilty under the Sri Lanka and Reclamation and Development Corporation Act.

9. The terms and conditions presently imposed and the terms and conditions that will be imposed in this connection in the future shall be adhered to.

 $S_{\text{ABARAGAMUWA}} P_{\text{ROVINCE}} \text{ - } R_{\text{ATHNAPURA}} D_{\text{ISTRICT}}$

SCHEDULE
$$(\mathbf{R}_1)$$

Low Lands, Marshes, Barren or Muddy Lands situated in the Pradeshiya Sabha limit of Eheliyagoda and the Divisional Secretary's Division of Eheliyagoda in Rathnapura District of the Sabaragamuwa Province and bounded as follows.

- North : Provincial boundary of Sabaragamuwa and Western Provinces and district boundary of Rathnapura and Kegalle Districts.
- East : Road from the District Boundary of Rathnapura and Kegalle Districts (from Wilegoda) to Kiriella.
- South : Road from Kiriella to the Provincial Boundary of Sabaragamuwa and Western Provinces via Yatapawwa.

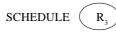
West : Provincial Boundary of Sabaragamuwa and Western Provinces.

SCHEDULE R ₂	$\Big)$
-	/

Low Lands, Marshes, Barren or Muddy Lands situated in the Pradeshiya Sabha limit of Kuruwita and the Divisional Secretary's Division of Kuruwita in Rathnapura District of the Sabaragamuwa Province and bounded as follows.

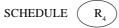
North : District Boundary of Rathnapura and Kegalle Districts.

- East : Road from the District Boundary of Rathnapura and Kegalle Districts to Kuruwiya via Sudagala.
- South : Colombo Rathnapura Main Road from Kuruwita to Parakaduwa via Pussella.
- West : Colombo Rathnapura Main Road from Parakaduwa to Eheliyagoda, Road from Eheliyagoda to the District Boundary of Rathnapura and Kegalle Districts (Wilegoda).



Low Lands, Marshes, Barren or Muddy Lands situated in the Pradeshiya Sabha limits of Kuruwita and Eheliyagoda and the Divisional Secretary's Division of Kuruwita, Kiriella and Eheliyagoda in Rathnapura District of the Sabaragamuwa Province and bounded as follows.

- North : Colombo Rathnapura Main Road from Eheliyagoda to Pussella via Parakaduwa.
- East : Colombo Rathnapura Main Road from Pussella to Kuruwita.
- South : Kuruganga from Kuruwita bridge to Kurugammodara Bridge (Bridge in Rathnapura-Panadura Main Road), Rathnapura Panadura Main Road from Kurugammodara Bridge to Kiriella.
- West : Road from Kiriella to Eheliyagoda via Hindurangala.



Low Lands, Marshes, Barren or Muddy Lands situated in the Pradeshiya Sabha limits of Kuruwita and Rathnapura and the Municipal Council limit of Rathnapura and the Divisional Secretary's Division of Kuruwita, Kiriella and Rathnapura in Rathnapura District of the Sabaragamuwa Province and bounded as follows.

North : Kuru Ganga from Owitagama to Kuruwita Bridge.
East : Colombo - Rathnapura Main Road from Kuruwita to Kalu Ganga Bridge *via* Kahengama.
South : Rathnapura - Panadura Main Road from Kuru Ganga Bridge to Kuruganmodara Bridge *via* Dodampe.
West : Kuru Ganga from Kuruganmodara Bridge to Owitigama.

R₅ SCHEDULE

Low Lands, Marshes, Barren or Muddy Lands situated in the Pradeshiya Sabha limits of Kuruwita and Rathnapura and the Municipal Council limit of Rathnapura and the Divisional Secretary's Division of Kuruwita and Rathnapura in Rathnapura District of the Sabaragamuwa Province and bounded as follows.

- North : District Boundary of Kegalle Rathnapura Districts.
- East : District Boundary of Kegalle Rathnapura Districts and Rath Ganga.
- South : Rath Ganga, Kalu Ganga, Rathnapura Colombo Main Road from Godigamuwa Bridge to Rathnapura.
- West : Rathnapura Colombo Main Road from Rathnapura to Kuruwita *via* Kosgoda and Road From Kuruwita to the District Boundary of Kegalle Rathnapura Districts *via* Sudagala.

SCHEDULE R₆

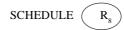
Low Lands, Marshes, Barren or Muddy Lands situated in the Pradeshiya Sabha limits of Kuruwita and Ayagama and the Divisional Secretary's Division of Kiriella and Ayagama in Rathnapura District of the Sabaragamuwa Province and bounded as follows.

- North : Rathnapura Panadura Main Road from the Provincial Boundary of Sabaragamuwa and Western Provinces to Kiriella *via* Epitawala.
- East : Rathnapura Panadura Main Road from Kiriella to Idangoda Road from Idangoda (from the Bridge over Kalu Ganga) to Ayagama *via* Singhalagama.
- South : Road from Ayagama to the Provincial Boundary of Sabaragamuwa and Western Provinces via Gawaragiriya.
- West : Provincial Bounday of Sabaragamuwa and Western Provinces.



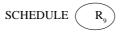
Low Lands, Marshes, Barren or Muddy Lands situated in the Pradeshiya Sabha limits of Kalawana and Ayagama and the Divisional Secretary's Division of Kalawana and Ayagama in Rathnapura District of the Sabaragamuwa Province and bounded as follows.

- North : Road from the Provincial Boundary of Sabaragamuwa and Western Provinces to Ayagama *via* Gawaragiriya.
- East : Road from Ayagama to Kukulegama North *via* Pimbura.
- South : Road from Kukulegama North to the Provincial Boundary of Sabaragamawa and Western Provinces *via* Kukulegama South.
- West : Provincial Bounday of Sabaragamuwa and Western Provinces.



Low Lands, Marshes, Barren or Muddy Lands situated in the Pradeshiya Sabha limits of Nivithigala, Kalawana, Rathnapura, Pelmadulla and Ayagama and the Divisional Secretary's Division of Kiriella, Ayagama, Elapatha, Nivithigala, Kalawana, Rathnapura and Pelmadulla in Rathnapura District of the Sabaragamuwa Province and bounded as follows.

- North : Rathnapura Panadura Main Road from Idangoda to Rathnapura Town via Dompe, Kalu Ganga Bridge.
- East : Road from Rathnapura Town on Wewelkandura *via* Alupotha, Horangala, Pebotuwa.
- South : Road from Wewelkandura to Kukulegama North.
- West : Road from Kukulegama North to Idangoda via Ayagama, Singhalagoda.



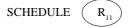
Low Lands, Marshes, Barren or Muddy Lands situated in the Pradeshiya Sabha limits of Pelmadulla and Nivithigala and the Munucipal Council limit of Rathnapura and the Divisional Secretariat Division of Elapatha, Pelmadulla and Nivithigala in Ratnapura District of the Sabaragamuwa Province and bounded as follows.

- North : Road from Mudduwa to Rathnapura Colombo Main Road (to Rathnapura), Rathnapura Colombo Main Road from Rathnapura to Thiriwanaketiya *via* Godigamuwa.
- East : Road from Thiriwanaketiya to Nivithigala *via* Dombagamma.
- South : Road from Nivithigala to Horangala *via* Pahala Karavita.
- West : Road from Horangala to Mudduwa via Amuwala.



Low Lands, Marshes, Barren or Muddy Lands situated in the Pradeshiya Sabha limits of Rathnapura and the Divisional Secretary's Division of Rathnapura in Rathnapura District of the Sabaragamuwa Province and bounded as follows.

North: Rath Ganga.East: Road from Rath Ganga to Gallella.South: Road from Gallella to Rath Ganga Bridge.West: Rath Ganga.



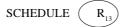
Low Lands, Marshes, Barren or Muddy Lands situated in the Pradeshiya Sabha limits of Rathnapura, Imbulpe and Balangoda and the Urban Council limit of Balangoda and the Divisional Secretary's Divisions of Rathnapura, Imbulpe and Balangoda in Rathnapura District of the Sabaragamuwa Province and bounded as follows.

North : Provincial Boundary of Sabaragamuwa and Central Provinces.

- East : Road from the Provincial Boundary of the Sabaragamuwa and Central Provinces to the Bridge over Walawe Ganga *via* Udagama, Olugantota.
- South : Road from the Bridge over Walawe Ganga to Gallella via Balangoda, Rassagala Alupotha.
- West : Road from Gallella to Rath Ganga.

Low Lands, Marshes, Barren or Muddy Lands situated in the Pradeshiya Sabha limit of Imbulpe and the Divisional Secretary's Division of Imbulpe in Rathnapura District of the Sabaragamuwa Province and bounded as follows.

- North : Provincial Boundary of Sabaragamuwa and Central Provinces.
- East : Belihul Oya.
- South : Road from Belihul Oya Bridge to Morahela via Samanala Wewa Bridge, Olugantota.
- West : Road from Morahela to the Provincial Boundary of Sabaragamuwa and Central Provinces *via* Udagama, Meddegama.



Low Lands, Marshes, Barren or Muddy Lands situated in the Pradeshiya Sabha limit of Imbulpe and the Divisional Secretary's Division of Imbulpe in Rathnapura District of the Sabaragamuwa Province and bounded as follows.

North : Provincial Boundary of Sabaragamuwa and Uva Provinces.
 East : Provincial Boundary of Sabaragamuwa and Central Provinces, Rathnapura - Badulla Main Road from the Provincial Boundary of Sabaragamuwa and Central Provinces (from Marangahawela) to Halpe.
 South : Rathnapura - Badulla Main Road from Halpe to Belihul Oya Bridge.
 West : Belihul Oya.

SCHEDULE ([R₁₄]

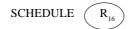
Low Lands, Marshes, Barren or Muddy Lands situated in the Pradeshiya Sabha limit of Imbulpe and the Divisional Secretary's Division of Imbulpe in Rathnapura District of the Sabaragamuwa Province and bounded as follows.

North	: Rathnapura - Badulla Main Road from Pambahinna to Marangahawela, Provincial Boundary of
	Sabaragamuwa and Uva Provinces.
East	: Provincial Boundary of Sabaragamuwa and Uva Provinces.
Carath	Mulasma Oue fame the Descipsion 1 Describer of Calence communes and Use Descipsion to Deschements de

- South : Mulgama Oya form the Provincial Boundary of Sabaragamuwa and Uva Provinces to Danduwankada..
- West : Road from Danduwankada to Pambahinna via Kumbalgama.

Low Lands, Marshes, Barren or Muddy Lands situated in the Pradeshiya Sabha limit of Imbulpe and the Urban Council limit of Imbulpe and the Divisional Secretary's Division of Imbulpe in Rathnapura District of the Sabaragamuwa Province and bounded as follows.

- North : Rathnapura Badulla Main Road from Samanala Wewa Bridge to Pambahinna road from Pambahinna to Kirimadehula.
- East : Road from Kirimaduhela to Watawala via Mulgama.
- South : Road from Watawala to Kirimetitenna via Bowaththa.
- West : Road from Kirimetithenna to Balangoda, Rathnapura Badulla Main Road from Balangoda to Samanalawewa Bridge *via* Rathmalawinna.



Low Lands, Marshes, Barren or Muddy Lands situated in the Pradeshiya Sabha limits of Rathnapura, Balangoda, Weligepola and Pelmadulla and the Urban Council limit of Balangoda and the Divisional Secretary's Divisions of Rathnapura, Balangoda, Opanayake and Pelmadulla in Rathnapura District of the Sabaragamuwa Province and bounded as follows.

- North : Road from Amunuthenna to Meddekanda via Rassagala
- East : Raod from Medde Kanda to Balangoda, Rathnapura Badulla Main Road from Balangoda to Ellepola
- South : Rathnapura Badulla Main Road from Ellepola to Lellopitiya via Opanayake, Pelmadulla.
- West : Road from Lellopitiya toAmunuthenna via Berenduwa, Bamagoda.

SCHEDULE **R**₁₇

Low Lands, Marshes, Barren or Muddy Lands situated in the Pradeshiya Sabha limits of Rathnapura and Pelmadulla and the Urban Council limit of Rathnapura and the Divisional Secretary's Division of Rathnapura and Pelmadulla in Rathnapura District of the Sabaragamuwa Province and bounded as follows.

- North : Road from Malwala Junction to Amunuthenna via Gallella.
- East : Road from Amunuthenna to Berenduwa via Banagoda.
- South : Road from Beranduwa to Lellopitiya, Rathnapura Badulla Main Road from Lellopitiya to Thiriwanaketiya.
- West : Rathnapura Badulla Main Road from Thiriwanaketiya to the Bridge over Kalu Ganga and Kalu Ganga.

Low Lands, Marshes, Barren or Muddy Lands situated in the Pradeshiya Sabha limits of Pelmadulla, Atakalampanna and Nivithigala and the Divisional Secretary's Divisions of Nivithigala, Kahawaththa and Pelmadulla in Rathnapura District of the Sabaragamuwa Province and bounded as follows.

- North : Rathnapura Badulla Main Road from Thiriwanaketiya to Pathakada via Lellopitiya.
- East : Rathnapura Badulla Main Road from Pathakada to Pelmadulla, Pelmadulla Nonagama Main Road from Pelmadulla to Nugawela.
- South : Road from Nugawela to Niwithigala via Watapotha.
- West : Road from Niwithigala to Thiriwanaketiya via Mawdella.

SCHEDULE R₁₉

Low Lands, Marshes, Barren or Muddy Lands situated in the Pradeshiya Sabha limits of Pelmadulla, Weligepola and Atakalampanna and the Divisional Secretary's Divisions of Pelmadulla, Opanayaka, Weligepola, Godakawela and Kahawaththa in Rathnapura District of the Sabaragamuwa Province and bounded as follows.

- North : Road from Pelmadulla to Uduwela via Hunuwala, Opanayake.
- East : Road from Udawela to Ranwala via Akarella.
- South : Road from Ranwala to Pallegama, Pelmadulla Nonagama Main Road from Pallegama to Madampe *via* Godakawela.
- West : Pelmadulla Nonagama Main Road from Madampe to Pelmadulla via Nugawela, Panawenna.



Low Lands, Marshes, Barren or Muddy Lands situated in the Pradeshiya Sabha limits of Balangoda, Weligepola and Atakalampanna and the Urban Council limit of Balangoda and the Divisional Secretary's Division of Opanayaka, Weligepola, Godakawela and Balangoda in Rathnapura District of the Sabaragamuwa Province and bounded as follows.

North : Rathnapura - Badulla Main Road from Udawela to Balangoda *via* Ellepola, Road from Balangoda to Kirimetithenna.

- East : Road from Kirimetithenna to Thalahena via Gangodagama, Badullegama.
- South : Road from Thalahena to Pallegama *via* Balawinna.

West : Road from Pallegama to Udawela via Ranwala, Akarella.

SCHEDULE R₂₁

Low Lands, Marshes, Barren or Muddy Lands situated in the Pradeshiya Sabha limits of Weligepola and Balangoda and the Divisional Secretary's Divisions of Weligepola and Balangoda in Rathnapura District of the Sabaragamuwa Province and bounded as follows.

North: Road from Kirimetithenna to Nedungomuwa via Bowaththa.East: Road from Nedungomuwa to Handagirigoda via GodakumburaSouth: Road from Handagirigoda to Kelegammana via Kanaththewathugoda.

West : Road from Kelegammana to Kirimetithenna via Ihalagama, Ketagoda.

SCHEDULE R₂₂

Low Lands, Marshes, Barren or Muddy Lands situated in the Pradeshiya Sabha limits of Weligepola and Balangoda and the Divisional Secretary's Divisions of Weligepola and Balangoda in Rathnapura District of the Sabaragamuwa Province and bounded as follows.

- North : Mulgama Oya (The river runs to Samanala Wewa) and the Provincial Boundary of Sabaragamuwa and Uva Provinces.
 East : Provincial Boundary of Sagaragamuwa and Uva Provinces (Weli Oya).
- South : Boundary of the Udawalawa Reservation.
- West : Road from the Boundary of Udawalawa Reservation to Mulgama Oya (The river runs to Samanala Wewa) *via* Mulgama.



Low Lands, Marshes, Barren or Muddy Lands situated in the Pradeshiya Sabha limits of Nivithigala, Kalawana and Atakalanpanna and the Divisional Secretary's Divisions of Nivithigala, Kahawaththa, Godakawela and Kalawana in Rathnapura District of the Sabaragamuwa Province and bounded as follows.

- North : Road from Pahala Karawita to Watapotha via Nivithigala.
- East : Road from Watapotha to Madampe South *via* Panapitiya and Galle Madampe Main Road from Madampe South to Rakwana.
- South : Road from Rakwana to Rammuke Ganga Bridge *via* Dolekanda (to Kajugaswaththa), Rambake Ganga and Koswaththa Ganga.
- West : Koswaththa Ganga, Road from Koswaththa Ganga Bridge to Pahala Karawita *via* Wewal Kandura, Pebotuwa, Udakara wita.

Low Lands, Marshes, Barren or Muddy Lands situated in the Pradeshiya Sabha limit of Atakalanpanna and the Divisional Secretary's Divisions of Godakawela and Kahawaththa in Rathnapura District of the Sabaragamuwa Province and bounded as follows.

North	: Road from Watapotha to Nugawela West
East	: Pelmadulla - Nonagama Main Road from Nugawela West to Madampe via Atakalanpanna.
South	: Road from Madampe to Panapitiya South via Madampe South.
West	: Road from Panapitiya South to Watapotha via Uda Hawpe.

8A I කොටස : (I) ඡෙදය - ශී ලංකා පුජාතාන්තික සමාජවාදී ජනරජයේ අති විශෙෂ ගැසට් පතුය - 2017.07.06 PART I : SEC. (I) - GAZETTE EXTRAORDINARY OF THE DEMOCRATIC SOCIALIST REPUBLIC OF SRI LANKA 06.07.2017

SCHEDULE R₂₅

Low Lands, Marshes, Barren or Muddy Lands situated in the Pradeshiya Sabha limits of Embilipitiya, Weligepola and Atakalanpanna and the Divisional Secretary's Divisions of Weligepola, Embilipitiya and Godakawela in Rathnapura District of the Sabaragamuwa Province and bounded as follows.

- North : Road from Kelegammana to Handagirigoda *via* Kanaththewathugoda.
- East : West Boundary of Udawalawa Reservation.
- South : Road from the Boundary of Udawalawa Reservation to Kolambageara and Pelmadulla Nonagama Main Road from Kolambageara to Pallewela.
- West : Road from Pallewela to Kelegammana via Badullegama, Thalgaskanda.

SCHEDULE

Low Lands, Marshes, Barren or Muddy Lands situated in the Pradeshiya Sabha limits of Weligepola, Balangoda and Embilipitiya and the Divisional Secretary's Divisions of Weligepola, Balangoda and Embilipitiya in Rathnapura District of the Sabaragamuwa Province and bounded as follows.

- North : Boundary of the Udawalawa Reservation.
- East : Provincial Boundary of Sabaragamuwa and Uva Provinces.
- South : Boundary of the Udawalawa Reservation.
- West : Boundary of the Udawalawa Reservation.



Low Lands, Marshes, Barren or Muddy Lands situated in the Pradeshiya Sabha limits of Embilipitiya, Kolonna and Atakalanpanna and the Divisional Secretary's Divisions of Embilipitiya. Kolonna and Godakawela in Rathnapura District of the Sabaragamuwa Province and bounded as follows.

- North : Pelmadulla Nonagama Main Road from Madampe to Pallebedda via Godakawela, Balawinna
- East : Pelmadulla Nonagama Main Road from Pallebedda to Thimbolketiya *via* Kolambageara.
- South : Angdolu Ganga, Road from Kolonna Bridge to Ereporuwa.
- West : Road from Ereporuwa to Buluthota and Galle Madampe Main Road from Buluthota to Madampe *via* Rakwana.

R₂₈ SCHEDULE (

Low Lands, Marshes, Barren or Muddy Lands situated in the Pradeshiya Sabha limits of Kalawana, Atakalanpanna and Kolonna and the Divisional Secretary's Divisions of Kalawana, Godakawela and Kolonna in Rathnapura District of the Sabaragamuwa Province and bounded as follows.

- North : Road from Rambuka to Rakwana via Dolekanda.
- East : Galle Madampe Main Road from Rakwana to Boraluwageina via Bulutota.
- South : Road from Boraluwageina to the Provincial Boundary of Sabaragamuwa and Southern Provinces, Provincial Boundary of Sabaragamuwa and Southern Provinces, Boundary of the Singharaja Forest, Maha Ganga and Delgoda Ganga.
- West : Road from Delgoda Ganga Bridge to Rammbuka via Hapugoda.

SCHEDULE ((R ₂₉)
------------	--------------------

Low Lands, Marshes, Barren or Muddy Lands situated in the Pradeshiya Sabha limit of Kalawana and the Divisional Secretary's Division of Kalawana in Rathnapura District of the Sabaragamuwa Province and bounded as follows.

North : Road from Kalawana to Koswaththa Ganga Bridge, Koswaththa Ganga.

- East : Koswaththa Ganga, Rambuke Ganga, Road from Rambuke Ganga bridge to Hapugoda.
- South : Road from Hapugoda to Delgoda Colony *via* Weddagala.
- West : Road from Delgoda Colony to Kalawana.

SCHEDULE R₃₀

Low Lands, Marshes, Barren or Muddy Lands situated in the Pradeshiya Sabha limit of Kalawana and the Divisional Secretary's Division of Kalawana in Rathnapura District of the Sabaragamuwa Province and bounded as follows.

- North : Road from Wewa Ganga Bridge to Kalawana *via* Kukulegama North.East : Road from Kalawana to Degoda Ganga Bridge *via* Delgoda, Maha Ganga, Heendola.
- South : Boundary of the Sinharaja Forest Reservation, Napola Dola, Koskulana Dola, Wewa Ganga.

West : Wewa Ganga.



Low Lands, Marshes, Barren or Muddy Lands situated in the Pradeshiya Sabha limit of Kalawana and the Divisional Secretary's Division of Kalawana in Rathnapura District of the Sabaragamuwa Province and bounded as follows.

- North : Road from the Provincial Boudary of Sabaragamuwa and Western Provinces to Wewa Ganga Bridge.
- East : Wewa Ganga, Koskulana Ganga, Napola Ganga.
- South : Foot Path from the Boundary of the Sinharaja Forest Reservation to the Provincial Boundary of Sabaragamuwa and Southern Provinces. Provincial Boundary of Sabaragamuwa and Southern Provinces.
- West : Provincial Boundary of Sabaragamuwa and Western Provinces.

SCHEDULE

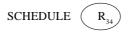
Low Lands, Marshes, Barren or Muddy Lands situated in the Pradeshiya Sabha limit of Kalawana and the Divisional Secretary's Division of Kalawana in Rathnapura District of the Sabaragamuwa Province and bounded as follows.

- North: Boundary of the Sinharaja Forest Reservation.East: Boundary of the Sinharaja Forest Reservation.
- South : Provincial Boundary of Sabaragamuwa and Southern Provinces.
- West : Provincial Boundary of Sabaragamuwa and Western Provinces.



Low Lands, Marshes, Barren or Muddy Lands situated in the Pradeshiya Sabha limit of Kolonna and the Divisional Secretary's Division of Kolonna in Rathnapura District of the Sabaragamuwa Province and bounded as follows.

- North : Road from Buluthota to Ereporuwa.
- East : Road from Erepourwa to Pupulaketiya via Kolonna.
- South : Road from Pupulaketiya to the Provincial Boundary of Sabaragamuwa and Southern Provinces *via* Dapana.
- West : Provincial Boundary of Sabaragamuwa and Southern Provinces, Road from the Provincial Boundary of Sabaragamuwa and Southern Provinces to Buluthota *via* Boraluwageiena.



Low Lands, Marshes, Barren or Muddy Lands situated in the Pradeshiya Sabha limits of Kolonna and Embilipitiya and the Divisional Secretary's Divisions of Kolonna and Embilipitiya in Rathnapura District of the Sabaragamuwa Province and bounded as follows.

- North : Andolu Ganga (from Kolonna to Thibolketiya).
- East : Pelmadulla Nonagama Main Road from Thimbolketiya to Embilipitiya Udagama via Maduwanwela.
- South : Road from Embilipitiya Udagama to Panamure.
- West : Road from Panamure to Kolonna via Jandura.

SCHEDULE **R**₃₅

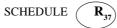
Low Lands, Marshes, Barren or Muddy Lands situated in the Pradeshiya Sabha limit of Embilipitiya and the Divisional Secretary's Division of Embilipitiya in Rathnapura District of the Sabaragamuwa Province and bounded as follows.

- North : Road from Kolambageara to the Boundary of the Udawalawa Reservation and Boundary of the Udawalawa Reservation.
- East : Provincial Boundary of Sabaragamuwa and Uva Provinces.
- South : Road from the Provincial Boundary of Sabaragamuwa and Uva Provinces to Pelmadulla Nonagama Main Road *via* Embilipitiya Pallegama.
- West : Pelmadulla Nonagama Main Road from Embilipitiya Udagama to Kolambageara via Maduwanwela.



Low Lands, Marshes, Barren or Muddy Lands situated in the Pradeshiya Sabha limits of Kolonna and Embilipitiya and the Divisional Secretary's Division of Kolonna and Embilipitiya in Rathnapura District of the Sabaragamuwa Province and bounded as follows.

- North : Road from Pupulaketiya to Panamure *via* Jandura
- East : Road from Panamure to the Provincial Boundary of Sabaragamuwa and Southern Provinces via Walagoda.
- South : Provincial Boundary of Sabaragamuwa and Southern Provinces.
- West : Provincial Boundary of Sabaragamuwa and Southern Provinces.



Low Lands, Marshes, Barren or Muddy Lands situated in the Pradeshiya Sabha limit of Embilipitiya and the Divisional Secretary's Division of Embilipitiya in Rathnapura District of the Sabaragamuwa Province and bounded as follows.

- North : Road from Panamure to Embilipitiya Udagama.
- East : Palmadulla-Nonagama Main Road from Embilipitiya Udagama to Padalangala via Pallegama.
- South : Provincial Boundary of Sabaragamuwa and Southern Provinces.
- West : Road from the Provincial Boundary of Sabaragamuwa and Southern Provinces to Panamure *via* Walalgoda.



Low Lands, Marshes, Barren or Muddy Lands situated in the Pradeshiya Sabha limit of Embilipitiya and the Divisional Secretary's Division of Embilipitiya in Rathnapura District of the Sabaragamuwa Province and bounded as follows.

- North : Road from Pallegama to the Provincial Boundary of Sabaragamuwa and Uva Provinces.
- East : Provincial Boundary of Sabaragamuwa and Uva Provinces.
- South : Provincial Boundary of Sabaragamuwa and Uva Provinces, Pelmadulla Nonagama Main Road from Siyambalagoda to Padalangala.
- West : Road from Padalangala to Pallegama via Thunkama'

07 - 675/1

I කොටස : (I) ඡෙදය - ශී ලංකා පුජාතාන්තික සමාජවාදී ජනරජයේ අති විශෙෂ ගැසට් පතුය - 2017.07.06 11A Part I : Sec. (I) - GAZETTE EXTRAORDINARY OF THE DEMOCRATIC SOCIALIST REPUBLIC OF SRI LANKA 06.07.2017

SRI LANKA LAND RECLAMATION AND DEVELOPMENT CORPORATION ACT No. 15 OF 1968 AS AMENDED BY SRI LANKA LAND RECLAMATION AND DEVELOPMENT CORPORATION (AMENDED) ACT No. 35 OF 2006 AND ACT No. 52 OF 1982 AND ACT No. 27 OF 1976

Order under Section 2(b) 1

BY virtue of the powers vested on me in terms of section 2(b)1 of the Sri Lanka Land Reclamation and Development Corporation Act No. 15 of 1968 as amended by Sri Lanka Land Reclamation and Development Corporation (Amended) Act No. 35 of 2006 and Act No. 52 of 1982 and Act No 27 of 1976, I, Patali Champika Ranawaka, Minister of Megapolis and Western Development through this Order determined and declare, with the concurrence of the subject Minister of Land that, areas described in schedules as Ke_1 - Ke_{31} situated in Kegalle district of the Sabaragamuwa Province to be an area of low lands, marshes, barren or muddy lands for the purpose of this Act. Below mentioned terms and conditions prescribed by the Sri Lanka Land Reclamation and Development Corporation have to be adheres to in carrying out any activity in this area.

PATALI CHAMPIKA RANAWAKA (M.P.), Minister of Megapolis and Western Development.

Ministry of Megapolis and Western Development, 17th & 18th Floors, Suhurupaya, Battaramulla, 28th June 2017.

TERMS AND CONDITIONS

1. The written approval of the Sri Lanka Land Reclamation and Development Corporation shall be obtained for filling or developing a portion of land located within any of these declared areas through a request made, using an application issued by the Corporation for that purpose.

2. The approval would be granted in terms of the Terms and Conditions recommended by the Planning Committee comprising the officers of the Department of Agrarian Services, Urban Development Authority, Central Environment Authority, and following officers of Sri Lanka Land Reclamation and Development Corporation; Chief Executive Officer/General Manager, Additional General Manager, Deputy General Manager (Special Project) Deputy General Manager (Lands. Marketing), Deputy General Manager (Research and Design), Deputy General Manager (Drainage and Reclamation) and Chief Legal Officer. (An officer of the respective Local Authority, of which the land located, will be called where necessary.)

3.Accordingly in case where such approval is granted under any terms and conditions made by the Sri Lanka Reclamation and Development Corporation, every individual who default to adhere such terms and conditions could be convicted guilty under the provisions of the Sri Lanka Reclamation and Development Corporation Act.

4.In case where the land proposed for development is a paddy land, the approval to be sought in terms of the formal plans and recommendations issued by the Sri Lanka Land Reclamation and Development Corporation on the request of the Commissioner General of Agrarian Services.

5.In case where the land proposed for development is not a paddy land, the Local Authority concerned shall confirm whether the recommendations issued by the Sri Lanka Land Reclamation and Development Corporation to be obtained for any sort of development activity related to land reclamation made within this declared area, prior to grant approval.

6. The recommendations of the other institutions concerned have to be obtained for the respective development purpose of the land proposed for development.

12A I කොටස : (I) ඡෙදය - ශී ලංකා පුජාතාන්තික සමාජවාදී ජනරජයේ අති විශෙෂ ගැසට් පතුය - 2017.07.06 PART I : Sec. (I) - GAZETTE EXTRAORDINARY OF THE DEMOCRATIC SOCIALIST REPUBLIC OF SRI LANKA 06.07.2017

7.Any individual authorized by the Chief Executive Officer of the Sri Lanka Land Reclamation and Development Corporation for the activities stipulated in the Act, shall have the power to access the declared area and anyone who disturbs such access could be convicted guilty under the provisions of the Sri Lanka Land Reclamation and Development Corporation Act.

8. Every individual who does not adhere to the terms and conditions published through this Gazette Notifications shall be guilty under the Sri Lanka Land Reclamation and Development Corporation Act.

9. The terms and conditions presently imposed and the terms and conditions that will be imposed in this connection in the future shall be adhered to.

SABARAGAMUWA PROVINCE - KEGALLE DISTRICT

Low lands, marshes, barren or muddy lands situated in the Pradesheeya Sabha limit of Rambukkana and the Divisional Secretary's Division of Rambukkana in Kegalle district of Sabaragamuwa province and bounded as follows.

North	:	Provincial boundary of Sabaragamuwa and north western provinces.
East	:	District boundary of Kandy and Kegalle districts.
South	:	B ₃₈₅ main road from Pabalgama to Rambukkana.
West	:	\mathbf{B}_{475} main road from Rambukkana to Walagammulla.

Low lands, marshes, barren or muddy lands situated in the Pradesheeya Sabha limit of Rambukkana and the Divisional Secretary's Division of Rambukkana in Kegalle district of Sabaragamuwa province and bounded as follows.

North	:	Provincial boundary of Sabaragamuwa and north - western provinces and B_{475} main road from
		Dombemada to Medagaladeniya.
East	:	B_{475} main road from Medagaladeniya to Rambukkana junction and B_{199} main road to Rambukkana
		junction.

South : Kandy - Colombo main road from Pallewela junction to Ranwala junction via Kegalle.

West : Polgahawela - Kegalle main road from Ranwala junction to Yatattewela.

Low lands, marshes, barren or muddy lands situated in the Pradesheeya Sabha limits of Rambukkana, Mawanella and Kegalle and the Divisional Secretary's Divisions of Rambukkana, Mawanella and Kegalle in Kegalle district of Sabaragamuwa province and bounded as follows.

North	:	B_{385} main road from Rambukkana to Gondawela and B_{385} main road from Rambukkana to Daluggala.
East	:	B ₃₈₅ main road from Gondawela to Mawanella junction.
South	:	A Kandy - Colombo road from Mawanella junction to Pallewela junction.
West	:	B ₁₉₉ road from Pallewela junction to Daluggala.



Low lands, marshes, barren or muddy lands situated in the Pradesheeya Sabha limits of Rambukkana, Mawanella and the Divisional Secretary's Divisions of Rambukkana, Mawanella in Kegalle district of Sabaragamuwa province and bounded as follows.

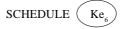
North : B₃₈₅ road to Dedunupitiya and Gondawela and Provincial boundary of Sabaragamuwa and Central provinces.

- East : Provincial boundary of Sabaragamuwa and Central provinces.
- South : Kandy Colombo main road from Warakapana to Mawanella junction.
- West : B_{385} road to Mawanella junction to Gondawela.

SCHEDULE (Ke₅)

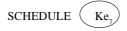
Low lands, marshes, barren or muddy lands situated in the Pradesheeya Sabha limit of Mawanella and the Divisional Secretary's Division of Mawanella in Kegalle district of Sabaragamuwa province and bounded as follows.

- North : Kandy Colombo A, main road from Warakapana to Mawanella junction.
- East : District boundary of Kandy and Kegalle districts.
- South : District boundary of Kandy and Kegalle districts and B₂₇₉ road from Gaddessa to Hemmathagama.
- West : B_{279} road from Hemmathagama to Mawanella junction.



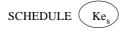
Low lands, marshes, barren or muddy lands situated in the Pradesheeya Sabha limits of Mawanella and Aranayake and the Divisional Secretary's Divisions of Mawanella and Aranayake in Kegalle district of Sabaragamuwa province and bounded as follows.

- North : B_{279} road from Mawanella to Kekirigoda and B_{278} road from Mawanella to Beminiwatta.
- East : B_{279} road from Kekirigoda to Hemmathagama.
- South : B_{279} road from Hemmathagama to Aranayake and B_{279} road from Aranayake to Dippitya.
- West : B₂₇₈ road from Gevilipitiya junction to Beminiwatta.



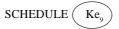
Low lands, marshes, barren or muddy lands situated in the Pradesheeya Sabha limits of, Mawanella and Aranayake and the Divisional Secretary's Divisions of, Mawanella and Aranayake in Kegalle district of Sabaragamuwa province and bounded as follows.

- North : B₂₇₉ road from Hemmathagama to Gadadessa and B₂₇₉ road from Hemmathagama to Kalahagoda.
- East : Provincial boundary of Sabaragamuwa and Central provinces.
- South : Provincial boundary of Sabaragamuwa and Central provinces and Maha Oya.
- West : B_{279} road from Aranayake to Kalagahagoda.



Low lands, marshes, barren or muddy lands situated in the Pradesheeya Sabha limits of Rambukkana, Kegalle, Aranayake and Mawanella and Urban Council Limit of Kegalle and the Divisional Secretary's Divisions of Rambukkana, Kegalle, Aranayake and Mawanella in Kegalle district of Sabaragamuwa province and bounded as follows.

- North : Kandy-Colombo A₁ main road from Mawanella junction to Kegalle junction.
- East : B_{278} road from Mawanella junction to Gewilipitiya junction.
- South : B_{136} road from Gewilipitiya junction to Pallegama.
- West : B_{136} road from Pallegama to Thalewela and A_{21} road from Thalewela to Kegalle junction.



Low lands, marshes, barren or muddy lands situated in the Pradesheeya Sabha limits of Aranayake, Yatiyantota, Galigamuwa and Kegalle and the Divisional Secretary's Divisions of Bulathkohupitiya, Aranayake and Kegalle in Kegalle district of Sabaragamuwa province and bounded as follows.

- North : B_{136} road from Gewilipitiya junction to Thalawela and AA_{21} road from Thalewela to Morontota.
- East : B_{278} road from Gevilipitiya to Aranayake and Maha oya.
- South : Provincial boundary of Sabaragumuwa and Central provinces, road from Dolosbage to Dedagala and B₆₇ main road from Dedagala to Bulathkohupitiya.
- West : AA_{21} road from Bulathkohupitiya to Morontota *via* Getiyamulla.



Low lands, marshes, barren or muddy lands situated in the Pradesheeya Sabha limits of Kegalle and Galigamuwa and Urban Council limit of Kegalle and the Divisional Secretary's Divisions of Kegalle and Galigamuwa in Kegalle district of Sabaragamuwa province and bounded as follows.

North	:	A ₁ Kandy-Colombo road from Kegalle junction to Ballapana Udabage and A ₂₁ Kegalle-Karawanella
		road from Kegalle junction to Marapana.
East	:	A ₂₁ Kegalle-Karawanella road from Marapana to Morontota.

- South : Road from Morontota to Kadigamuwa.
- West : B_{127} road from Kadigamuwa to Ballapana, Udabage.

SCHEDULE Ke₁₁

Low lands, marshes, barren or muddy lands situated in the Pradesheeya Sabha limits of Galigamuwa, Kegalle, Yatiyantota and Ruwanwella and the Divisional Secretary's Divisions of Galigamuwa, Kegalle, Bulathkohupitiya, Yatiyantota and Ruwanwella in Kegalle district of Sabaragamuwa province and bounded as follows.

North :	:	Road from Kiridana to Morontota and B ₁₂₇ road from Kiridana to Kanatuwawala.
East :	:	A ₂₁ Kegalle-Karawanella road from Morontota to Bulathkohupitiya via Getiyamulla.
South :	:	B_{27}^{27} road from Warawala to Maththamagoda.
West :	:	B_{177} road from Maththamagoda to Kiridana.

SCHEDULE (Ke₁₂)

Low lands, marshes, barren or muddy lands situated in the Pradesheeya Sabha limits of Galigamuwa and Warakapola and the Divisional Secretary's Divisions of Galigamuwa and Warakapola in Kegalle district of Sabaragamuwa province and bounded as follows.

North	:	A ₁ Kandy-Colombo road from Ballapana Udabage to Marapitiya.
East	:	\mathbf{B}_{127} road from Ballapana Udabage to Udugama.
South	:	$\mathbf{B}_{127}^{(1)}$ road from Udugama to Kotiyakumbura and road from Kotiyakumbura to Kiniwita.
West	:	B ₅₄₀ road from Kiniwita to Maripitiya.

Schedule	(1	Ke.
Scheune	(1	xu ₁₃
	\sim	~

Low lands, marshes, barren or muddy lands situated in the Pradesheeya Sabha limits of, Ruwanwella, Yatiyantota, Warakapola and Galigamuwa and the Divisional Secretary's Divisions of, Ruwanwella, Warakapola and Galigamuwa in Kegalle district of Sabaragamuwa province and bounded as follows.

North	:	B ₅₄₀ road from Galapitamada to Kiniwita and road from Kiniwia to Malmaduwa.
East	:	B_{127} road from Malmaduwa to Maththamagoda <i>via</i> Kotiyakumbura.
South	:	B_{127}^{127} road from Maththamagoda to Anguruwella <i>via</i> Warawala and B_{457} road from Anguruwella to
		Siyambalawala.
West	:	B ₄₅₇ road from Siyambalawala to Galapitamada.

I කොටස : (I) ඡෙදය - ශී ලංකා පුජාතාන්තික සමාජවාදී ජනරජයේ අති විශෙෂ ගැසට් පතුය - 2017.07.06 15A Part I : Sec. (I) - GAZETTE EXTRAORDINARY OF THE DEMOCRATIC SOCIALIST REPUBLIC OF SRI LANKA 06.07.2017

SCHEDULE Ke₁₄

Low lands, marshes, barren or muddy lands situated in the Pradesheeya Sabha limit of Ruwanwella and the Divisional Secretary's Division of Ruwanwella in Kegalle district of Sabaragamuwa province and bounded as follows.

- North : Road from Galapitamada to Dunumale.
- East : B_{457} road from Galapitamada to Anguruwella.
- South : B_{445} road from Anguruwella to Wahakula via Ruwanwella and AA_{21} road
- West : B₄₄₅ road from Vahakula to Daluwalana and the provincial boundary of Sabaragamuwa and Western Provinces.

Low lands, marshes, barren or muddy lands situated in the Pradesheeya Sabha limits of Warakapola and Ruwanwella and the Divisional Secretary's Divisions of Warakapola and Ruwanwella in Kegalle district of Sabaragamuwa province and bounded as follows.

- North : A₁ Kandy-Colombo road from Warakapola to Dummaladeniya.
- East : B_{457} road from Warakapola to Galapitamada.
- South : Road from Galapitamada to Dunumale and provincial boundary of Sabaragmuwa and Western provinces.
- West : Provincial boundary of Sabaragamuwa and Western provinces.

Low lands, marshes, barren or muddy lands situated in the Pradesheeya Sabha limits of Warakapola and Ruwanwella and the Divisional Secretary's Divisions of Warakapola and Ruwanwella in Kegalle district of Sabaragamuwa province and bounded as follows.

North : A₁ Kandy-Colombo Main road from Marapitiya to Warakapola.
 East : B₅₄₀ road from Marapitiya to Kiniwita.
 South : B₅₄₀ road from Kiniwita to Galapitamada and B₅₄₇ road from Galapitamada to Balaharuwa.
 West : B₅₄₇ road from Balaharuwa to Warakapola junction.

Low lands, marshes, barren or muddy lands situated in the Pradesheeya Sabha limits of Galigamuwa, Kegalle, Warakapola and Rambukkana Uraban Council limit of Kegalle and the Divisional Secretary's Divisions of Galigamuwa, Kegalle, Warakapola and Rambukkana in Kegalle district of Sabaragamuwa province and bounded as follows.

- North : Provincial boundary of Sabaragamuwa and North-western provinces.
- East : A_{19} Kegalle-Polgahawela road from Ambuwangala to Ranwala.
- South : A Kandy-Colombo main road from Ranwala to Ambepussa junction via Galigamuwa.
- West : A₆ Ambepussa-Trincomalee road from Ambepussa junction to Alawwa railway station and the Provincial boundary of Sabaragamuwa and North-western provinces.

Low lands, marshes, barren or muddy lands situated in the Pradesheeya Sabha limit of Warakapola and the Divisional Secretary's Divisions of Warakapola in Kegalle district of Sabaragamuwa province and bounded as follows.

North	:	A ₆ Ambepussa-Trincomalee road from Alawwa railway station to Thulhiriya.
East	:	A Ambepussa-Trincomalee road from Thulhiriya to Ambepussa junction.

- South : A₁ Kandy-Colombo main road from Ambepussa junction to Dummaladeniya and the district boundary of Kurunegala and Kegalle districts.
- West : District boundary of Kurunegala and Kegalle districts.

SCHEDULE Ke₁₉

Low lands, marshes, barren or muddy lands situated in the Pradesheeya Sabha limits of, Bulathkohupitiya and Yatiyantota and the Divisional Secretary's Divisions of Bulathkohupitiya and Yatiyantota in Kegalle district of Sabaragamuwa province and bounded as follows.

North	ı :	A_{21} Kegalle-Karawanella road from Panapitiya to Bulathkohupitiya and B_{67} road from Bulathkohupitiya
		to Dolosbage.
East	:	Provincial boundary of Sabaragamuwa and Central provinces.
South	ı :	B_{482} road from Horaballa to Warakagoda.

West : B_{385}^{1} road from Waragoda to Panapitiya.

SCHEDULE Ke₂₀

Low lands, marshes, barren or muddy lands situated in the Pradesheeya Sabha limits of Ruwanwella and Yatiyantota and the Divisional Secretary's Divisions of Ruwanwella, Bulathkohupitiya and Yatiyantota in Kegalle district of Sabaragamuwa province and bounded as follows.

North	:	AA_{21} road from Panapitiya to Warawala.
East	:	B ₃₅₈ road from Panapitiya to Warakagoda.
South	:	$B_{_{482}}^{_{70}}$ road from Warakagoda to Yatiyantota and AA ₇ road from Yatiyantota to Karawanella.
West	:	AA ₂₁ road from Karawanella to Warawala via Ruwanwella.



Low lands, marshes, barren or muddy lands situated in the Pradesheeya Sabha limits of Yatiyantota and Dehiowita and the Divisional Secretary's Divisions of Dehiowita, Yatiyantota and Bulathkohupitiya in Kegalle district of Sabaragamuwa province and bounded as follows.

North	:	B ₄₈₂ road from Yatiyantota to Horaballa.
East	:	Provincial boundary of Sabaragamuwa and Central provinces.
South	:	A ₇ Avissawella-Hatton-Nuwaraeliya road from Yatweriya to Hakbellawa.
West	:	AA ₇ road from Hakbellawa to Yatiyantota.



Low lands, marshes, barren or muddy lands situated in the Pradesheeya Sabha limits of Yatiyantota, Deraniyagala, Ruwanwella and Dehiowita and the Divisional Secretary's Divisions of Dehiowita, Yatiyantota, Deraniyagala and Ruwanwella in Kegalle district of Sabaragamuwa province and bounded as follows.

North	:	A ₇ Avissawella-Hatton-Nuwaraeliya road from Karawanella to Yatiweriya via Yatiyantota, Halbellawa,
		Kithulgala and Orutota.
East	:	Provincial boundary of Sabaragamuwa and Central provinces.
South	:	B ₉₃ road from Koswaththa to Dehiowita via Polgaswaththa, Basnagala, Anhettigama and Deraniyagala.
West	:	A_7^{\sim} Avissawella-Hatton-Nuwaraeliya road from Dehiowita to Karawanella.

I කොටස : (I) ජෛදය - ශී ලංකා ප්රාතාන්තික සමාජවාදී ජනරජයේ අති විශෙෂ ගැසට් පතුය - 2017.07.06 17A Part I : Sec. (I) - GAZETTE EXTRAORDINARY OF THE DEMOCRATIC SOCIALIST REPUBLIC OF SRI LANKA 06.07.2017

SCHEDULE (Ke₂₃)

Low lands, marshes, barren or muddy lands situated in the Pradesheeya Sabha limits of Dehiowita and Ruwanwella and the Divisional Secretary's Divisions of Dehiowita and Ruwanwella in Kegalle district of Sabaragamuwa province and bounded as follows.

North : Kelani ganga and A₂₁ Kegalle-Karawanella road from Ruwanwella to Karawanella.

East : A₇ Avissawella-Hatton-Nuwaraeliya road from Karawanella to Dehiowita.

- South : A₄ Colombo-Rathnapura-Batticaloa road from Dehiowita to Avissawella.
- West : District boundary of Gampaha and Kegalle districts and Kelani ganga.

Low lands, marshes, barren or muddy lands situated in the Pradesheeya Sabha limit of Ruwanwella and the Divisional Secretary's Divisions of Ruwanwella in Kegalle district of Sabaragamuwa province and bounded as follows.

- North : District boundary of Gampaha and Kegalle districts and B_{445} road from Daluwalana to Wahakula.
- East : B_{445} road from Wahakula to Ruwanwella and Kelani ganga.
- South : Kelani ganga and B_{408} road from Medagosa to Mahadeniya.
- West : B_{408} road from Mahadeniya to Puranpoththa.

SCHEDULE (Ke₂₅

Low lands, marshes, barren or muddy lands situated in the Pradesheeya Sabha limit of Ruwanwella and the Divisional Secretary's Divisions of Ruwanwella in Kegalle district of Sabaragamuwa province and bounded as follows.

- North : B₄₀₈ road from Puranpoththa to Amithirigala and District boundary of Gampaha and Kegalle districts.
- East : B_{408} road from Amithirigala to Medagoda and Kelani ganga.
- South : District boundary of Gampaha and Kegalle districts.
- West : District boundary of Gampaha and Kegalle districts.



Low lands, marshes, barren or muddy lands situated in the Pradesheeya Sabha limits of, Dehiowita and the Divisional Secretary's Divisions of Dehiowita in Kegalle district of Sabaragamuwa province and bounded as follows.

- North : A4 Colombo-Rathnapura-Batticaloa road from Avissawella to Dehiowita.
- East : B_{110} road from Dehiowita to Panawala.
- South : $B_{110}^{(1)}$ road from Panawala to Wilegoda and District boundary of Rathnapura and Kegalle districts.
- West : District boundary of Rathnapura and Kegalle districts.

SCHEDULE (Ke₂₇

Low lands, marshes, barren or muddy lands situated in the Pradesheeya Sabha limits of Dehiowita and Deraniyagala and the Divisional Secretary's Divisions of Dehiowita and Deraniyagala in Kegalle district of Sabaragamuwa province and bounded as follows.

- North : B₉₃ road from Dehiowita to Deloluwa and the causeway cum bridge (*Sapaththu palama*) road from Dehiowita.
- East : B_{93} road from Deloluwa to Anhettigama.
- South : Seethawaka ganga.
- West : B_{110} road from Batahgala to the causeway cum bridge (*Sapaththu palama*).



Low lands, marshes, barren or muddy lands situated in the Pradesheeya Sabha limits of Dehiowita and Deraniyagala and the Divisional Secretary's Divisions of Dehiowita and Deraniyagala in Kegalle district of Sabaragamuwa province and bounded as follows.

North:Seethawaka ganga.East:Road from Ambanwella to Demada.South:District boundary of Rathnapura and Kegalle districts.West:B₁₁₀ road from Weligoda to Batangoda.



Low lands, marshes, barren or muddy lands situated in the Pradesheeya Sabha limits of Dehiowita and Deraniyagala and the Divisional Secretary's Divisions of Dehiowita and Deraniyagala in Kegalle district of Sabaragamuwa province and bounded as follows.

North	:	Seethawaka ganga.
East	:	Road from Anhettigama to Magala via Pothdenikanda, Yatawala.
South	:	District boundary of Rathnapura and Kegalle districts.
West	:	Road from Demeda to Ambanwala.



Low lands, marshes, barren or muddy lands situated in the Pradesheeya Sabha limits of Deraniyagala and the Divisional Secretary's Divisions of Deraniyagala in Kegalle district of Sabaragamuwa province and bounded as follows.

- North : Road from Basnagala to Polgaswaththa.
- East : Road from Polgaswaththa to Maliboda.
- South : Road from Maliboda to Anhettigama.

West : Road from Anhettigama to Basnagala.

SCHEDULE Ke₃₁

Low lands, marshes, barren or muddy lands situated in the Pradesheeya Sabha limit of Deraniyagala and the Divisional Secretary's Division of Deraniyagala in Kegalle district of Sabaragamuwa province and bounded as follows.

North	:	Road from Minuwandeniya to Padaha provincial boundary of Central and Sabaragamuwa provices.
East	:	Provincial boundary of Central and Sabaragamuwa provinces and District boundary of Nuwaraeliya
		and Kegalle districts.
South	:	District boundary of Rathnapura and Kegalle districts.
West	:	Road from Magala to Padaha.

07-675/2